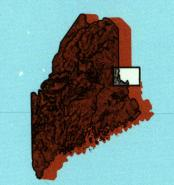


Danforth

MAINE-NEW BRUNSWICK


1:100 000-scale metric

topographic map



30 X 60 MINUTE QUADRANGLE SHOWING

- Contours and elevations
- in meters
- Highways, roads and other manmade structures
- Water features
- Woodland areas
- Geographic names



Produced by the United States Geological Survey
Compiled from USGS 1:62 500-scale topographic
maps dated 1930-1958. Planimetry revised from
aerial photographs taken 1989-90 and other source
data. Revised information not field checked. Map edited 1993
Canadian portion copied from Department of Energy, Mines
and Resources, 1:50,000-scale topographic maps dated 1980-81
Canadian portion of this map © by Her Majesty the Queen
in Right of Canada, and may not be reproduced or
redistributed without express consent of Energy, Mines
and Resources Canada, 4th Floor, 615 Booth Street,
Ottawa, Ontario, K1A 0E9

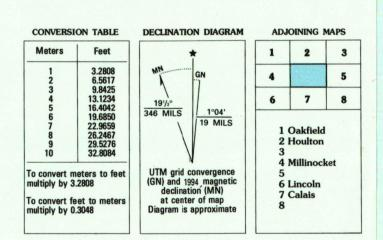
1927 North American Datum (NAD 27). Projection and 10 000-meter grid: Universal Transverse Mercator, zone 19 25 000-foot ticks: Maine coordinate system, east zone The difference between NAD 27 and North American Datum of 1983 (NAD 83) is too small to show at this scale. The values of the shift between the datums for 7.5-minute intersections are given in USGS Bulletin 1875

There may be private inholdings within the boundaries of the National or State reservations shown on this map

CONTOUR INTERVAL 10 METERS

NATIONAL GEODETIC VERTICAL DATUM OF 1929 ELEVATIONS SHOWN TO THE NEAREST METER

THE U.S. PORTION OF THIS MAP COMPLIES WITH NATIONAL MAP ACCURACY STANDARDS



FOR SALE BY U. S. GEOLOGICAL SURVEY DENVER, COLORADO 80225, OR RESTON, VIRGINIA 22092

opographic Map Symbols

Primary highway, hard surface

Secondary highway, hard surface

Light duty road, principal street, hard or improved surface

Other road or street; trail

Route marker: Interstate; U.S.; State

Railroad: standard gage; narrow gage

Bridge; overpass; underpass

Tunnel: road; railroad

Built up area; locality; elevation

Airport; landing field; landing strip

National boundary

County boundary

Civil township boundary

U.S. public lands survey: range, township; section

Range, township; section line: protracted

Power transmission line; pipeline

Dam; dam with lock

Cemetery; building

Windmill; water well; spring

Mine shaft; adit or cave; mine, quarry; gravel pit

Campground; picnic area; U.S. location monument

Ruins; cliff dwelling

Distorted surface: strip mine, lava; sand

Contours: index; intermediate; supplementary

Bathymetric contours: index; intermediate

Stream, lake: perennial; intermittent

Stream, lake: perennial; intermittent

SGS AND Appemphlet describing topographic maps is available on request MAP ARCHIVES

OCT 25 1994