

Prepared by the Army Map Service (AMGN), Corps of Engineers, U.S. Army, Washington, D.C. Compiled in 1954 by photogrammetric methods and from United States quadrangles, 1:50,000 and 1:62,500, 1903-1949. Planimetric detail revised by photo-planimetric methods. Hori-zontal and vertical control by USGS and USC&GS. Map field checked 1954. Limited revision by U.S. Geological Survey 1967. 100,000-foot grids based on Maine coordinate system, east and west zones 10,000-meter Universal Transverse Mercator grid ticks, zone 19, shown in blue.

	AD DATA 1954 LEGE	RTIA
POPULATED PLACES	BOSTON	distar ROAD Har M T Har T
5,000 to 25,000 1,000 to 5,000 Less than 1,000 RAILROADS Standard gauge Narrow gauge	Fishkill	
BOUNDARIES InternationalState County Park or reservation	Landing area Seaplane airport Seaplane anchorage Woods-brushwood	

D IALLY REVISED 1967 tances in miles between stars

 DADS

 Hard surface, heavy duty

 More than two lanes wide

 Two lanes wide; Federal route marker

 Hard surface, medium duty

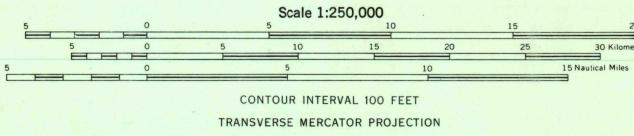
 More than two lanes wide

 Two'lanes wide; State, Interstate route markers

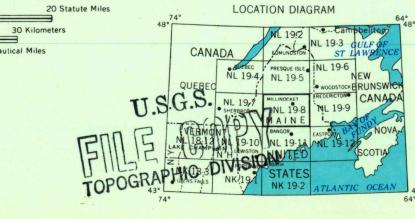
mproved light duty_____ Inimproved dirt_____ _ _ _ _ _ _ _ _ _ Landmarks: School; Church; Other_ 1 1 . Horizontal control point ____ Spot elevation in feet ______.22/ Marsh or swamp______ Intermittent or dry stream_

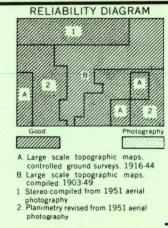
Power line_

Approximate road alinement



1965 MAGNETIC DECLINATION FROM TRUE NORTH FOR THIS SHEET VARIES FROM 19° (340 MILS) WESTERLY FOR THE CENTER OF THE WEST EDGE TO 21° (370 MILS) WESTERLY FOR THE CENTER OF THE EAST EDGE. FOR SALE BY U.S. GEOLOGICAL SURVEY, WASHINGTON, D.C. 20242





USGS Historical File Topographic Division

MILLINOCKET, MAINE 1954 LIMITED REVISION 1967

JUN 7 1968

4580