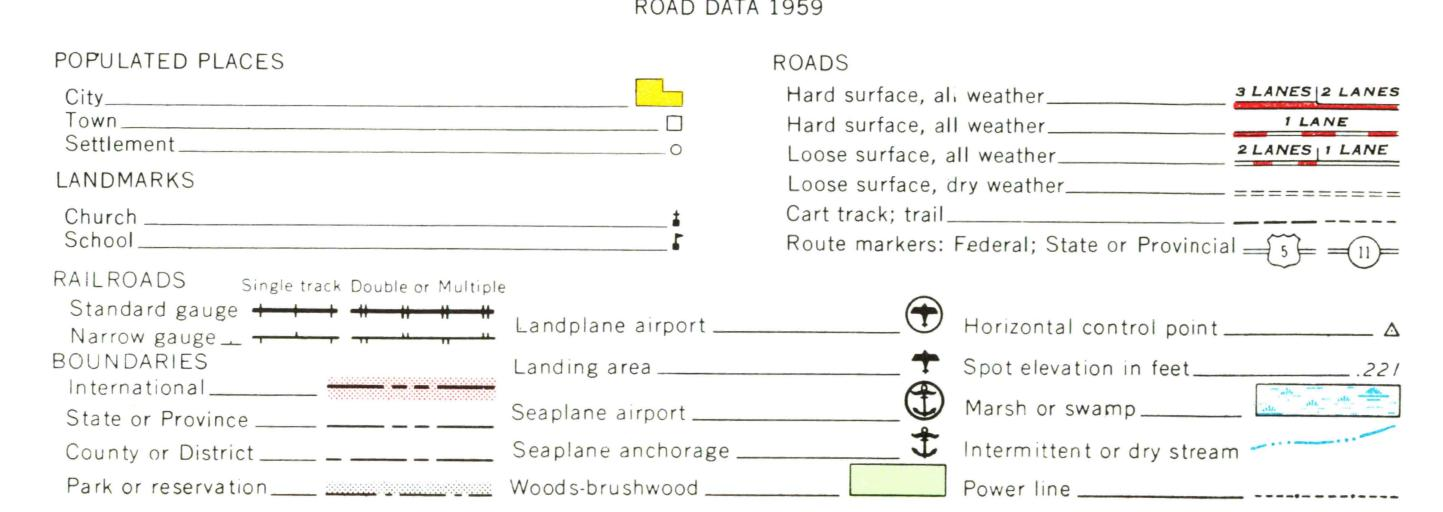
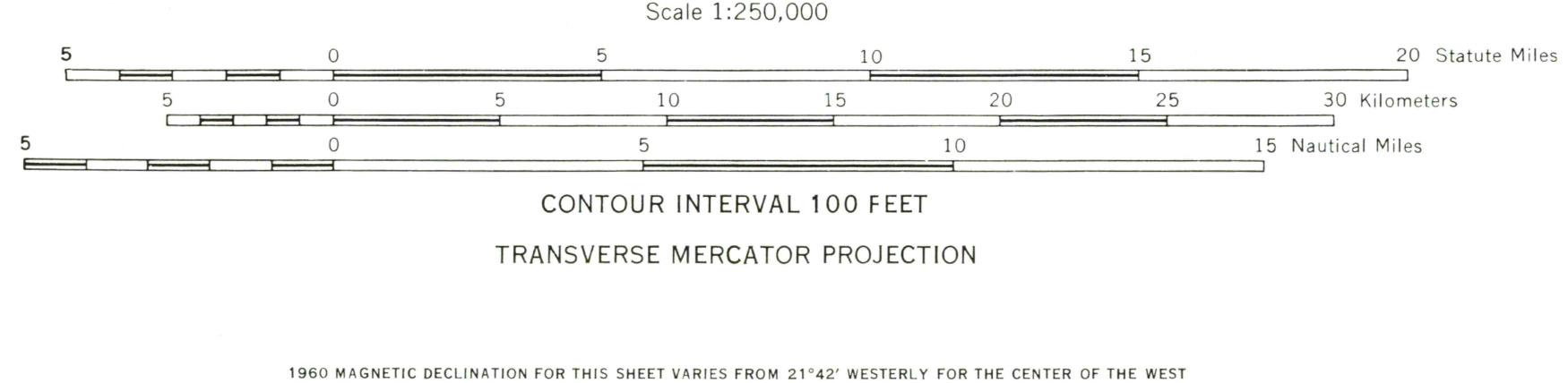


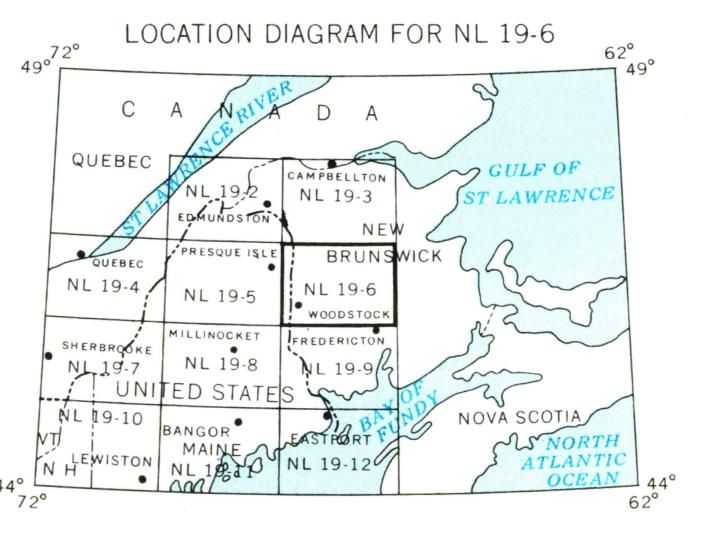
100,000-foot grid based on Maine coordinate system, east zone 10,000-meter Universal Transverse Mercator grid ticks, zone 19, shown in blue





EDGE TO 22°56' WESTERLY FOR THE CENTER OF THE EAST EDGE. MEAN ANNUAL CHANGE IS 0°02' EASTERLY.

FOR SALE BY U.S. GEOLOGICAL SURVEY, RESTON, VIRGINIA 22092





WOODSTOCK, N.B., CAN.; MAINE, U.S. 1959