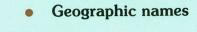
Sault Ste. Marie South **MICHIGAN**


46084-A1-PL-100

1:100 000-scale planimetric map

30 X 60 MINUTE QUADRANGLE

- Highways, roads and other manmade structures
- Water features
- Woodland areas






Produced by the United States Geological Survey Compiled from USGS 1:24 000-scale topographic maps dated 1951-1976. Planimetry revised from aerial photographs taken 1982 and other source data. Revised information not field checked. Map edited 1984 Projection and 10 000-meter grid, zone 16, Universal Transverse Mercator 25 000-foot grid ticks based on Michigan coordinate system, north zone 1927 North American Datum

To place on the predicted North American Datum 1983, move the projection lines 3 meters north and 1 meter east There may be private inholdings within the boundaries of the National or State reservations shown on this map

ELEVATIONS SHOWN TO THE NEAREST METER

THIS MAP COMPLIES WITH NATIONAL MAP ACCURACY STANDARDS



FOR SALE BY U.S. GEOLOGICAL SURVEY RESTON, VIRGINIA 22092

Topographic Map Symbols

Secondary highway, hard surface.... Light duty road, principal street, hard or improved surface ... Other road or street; trail...... Route marker: Interstate; U.S.; State ... Railroad: standard gage; narrow gage.... Tunnel: road; railroad...... Built up area; locality; elevation ... Windmill; water well; spring....

A pamphlet describing topographic maps is available on request