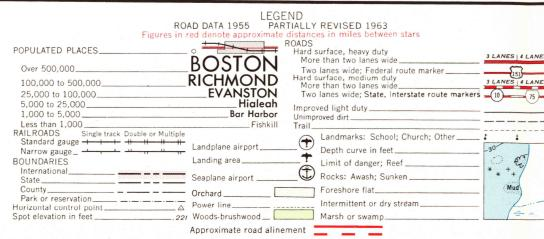
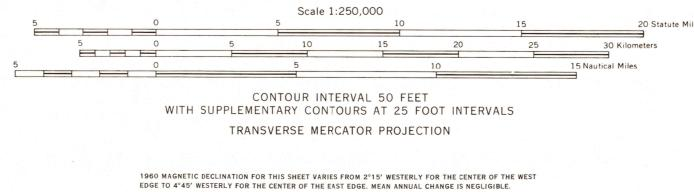


100,000-foot grids based on Michigan coordinate system, central and

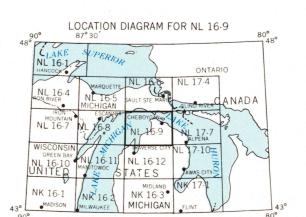
10,000-meter Universal Transverse Mercator grid ticks, zone 16, shown

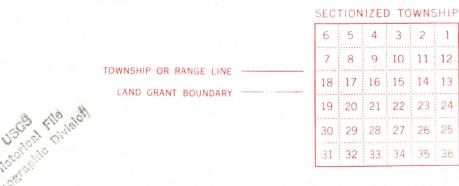




FOR SALE BY U.S. GEOLOGICAL SURVEY, DENVER, COLORADO 80225, OR WASHINGTON, D. C. 20242

A FOLDER DESCRIBING TOPOGRAPHIC MAPS AND SYMBOLS IS AVAILABLE ON REQUEST





CHEBOYGAN, MICHIGAN 1955
LIMITED REVISION 1963