Battle Lake MINNESOTA

46095-A1-PL-100

1:100 000-scale planimetric map




30 X 60 MINUTE QUADRANGLE SHOWING

- Elevations in meters
- Highways, roads and other

manmade structures

- Water features
- Woodland areas
- Geographic names



Produced by the United States Geological Survey
Compiled from USGS 1:24 000 and 1:62 500-scale topographic maps
dated 1969-1973. Planimetry revised from aerial photographs
taken 1984 and other source data. Revised information not
field checked. Map edited 1986

Universal Transverse Mercator
25 000-foot grid ticks based on Minnesota coordinate
system, central zone
1927 North American Datum
To place on the predicted North American Datum 1983, move
the projection lines 7 meters north and 24 meters east


Projection and 10 000-meter grid, zone 15,

the projection lines 7 meters north and 24 meters east

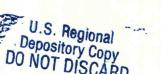
There may be private inholdings within the boundaries of
the National or State reservations shown on this map

NATIONAL GEODETIC VERTICAL DATUM OF 1929 ELEVATIONS SHOWN TO THE NEAREST METER

THIS MAP COMPLIES WITH NATIONAL MAP ACCURACY STANDAR



FOR SALE BY U. S. GEOLOGICAL SURVEY RESTON, VIRGINIA 22092



Topographic Map Symbols

Primary highway, hard surface...

Secondary highway, hard surface...

Light duty road, principal street, hard or improved surface...

Other road or street; trail...

Route marker: Interstate; U.S.; State

Railroad: standard gage; narrow gage...

Bridge; overpass; underpass...

Tunnel: road; railroad...

Built up area; locality; elevation...

Airport; landing field; landing strip...

National boundary...

State boundary...

County boundary...

National or State reservation boundary...

Land grant boundary...

U.S. public lands survey: range, township; section...

Range, township; section line: protracted...

Power transmission line; pipeline...

Dam; dam with lock...

Cemetery; building...

Windmill; water well; spring...

Mine shaft; adit or cave; mine, quarry; gravel pit...

Campground; picnic area; U.S. location monument...

Ruins; cliff dwelling...

Distorted surface: strip mine, lava; sand...

Contours: index; intermediate; supplementary...

Bathymetric contours: index; intermediate

Stream, lake: perennial; intermittent...

Rapids, large and small; falls, large and small...

Area to be submerged; marsh, swamp...

A pamphlet describing topographic maps is available on request
THUR H. ROBINSON MAP LIBRARY
University of Wisconsin-Madison

OCT 2 1986 BOOG-9/8