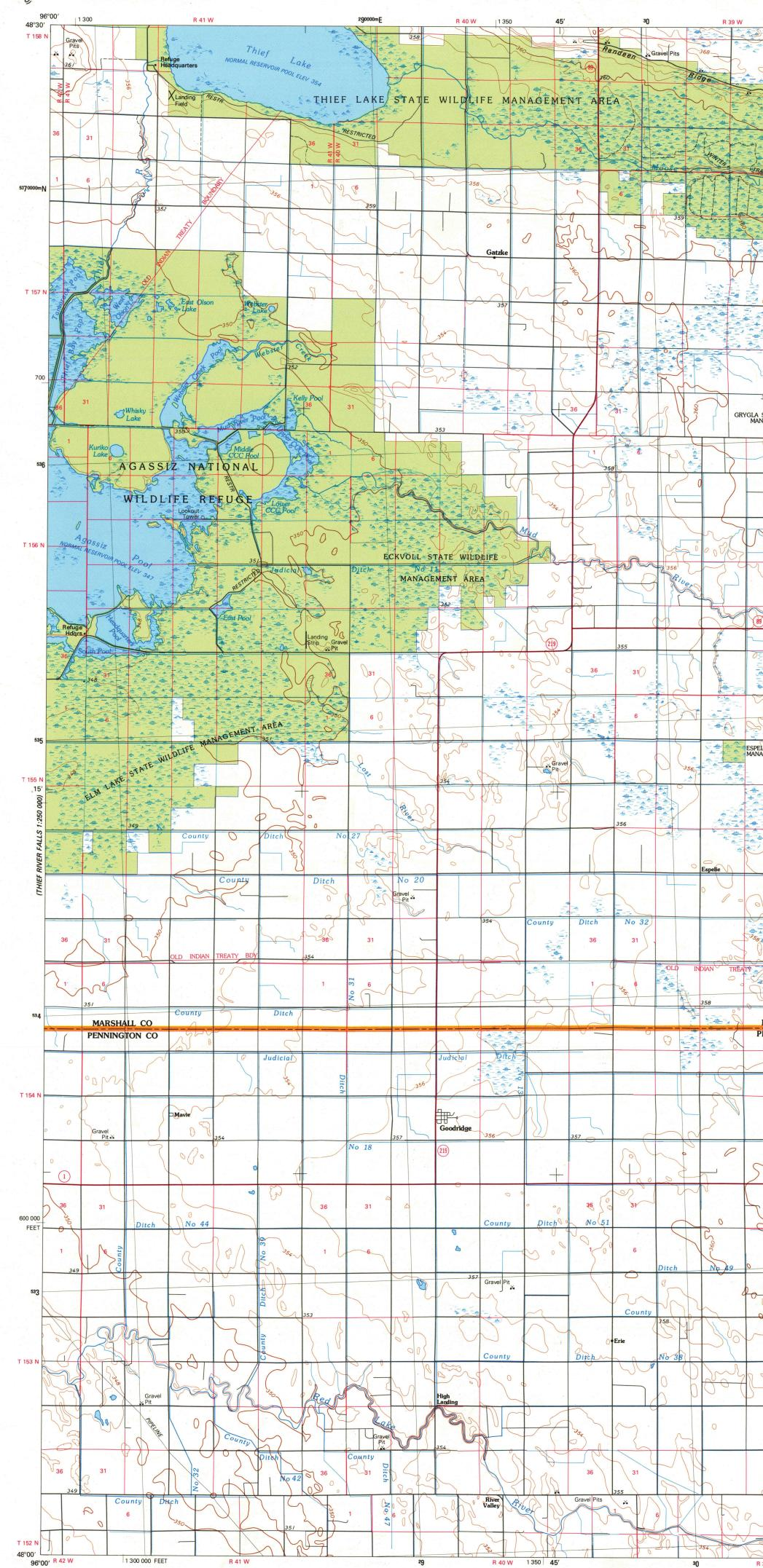
UNITED STATES DEPARTMENT OF THE INTERIOR **GEOLOGICAL SURVEY**



Mapped, edited, and published by the Geological Survey in cooperation with the Bureau of Land Management Compiled in 1977 from USGS 1:24 000-scale topographic maps dated 1962-1974. See index for dates of individual maps Planimetry revised from aerial photographs taken 1974 and other source data. Revised information not field checked Projection and 10 000-meter grid, zone 15: Universal **Transverse Mercator**

50 000-foot grid ticks based on Minnesota coordinate

system, north zone 1927 North American datum

INDEX TO 1:24 000-SCALE MAPS

 1
 2
 3
 4
 5
 6
 7
 8

 1
 2
 3
 4
 5
 6
 7
 8

 9
 10
 11
 12
 13
 14
 15
 16

 17
 18
 19
 20
 21
 22
 23
 24

 17
 18
 19
 20
 21
 22
 23
 24

 17
 18
 19
 20
 21
 22
 23
 24

 17
 18
 19
 20
 21
 22
 23
 24

 17
 18
 19
 20
 21
 22
 23
 24

 16
 6atzke SW-1962
 26
 6odd take-1973 (OM)
 22
 Jelle NE-1973 (OM)

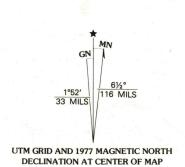
 25
 26
 27
 28
 29
 30
 31
 32
 24
 Four Town NW-1973 (OM)
 27
 Erie -1972 (OM)

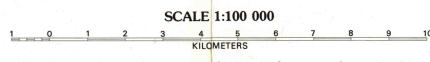
 26
 26
 27
 28
 29
 30
 31
 32
 24
 Gatzke SK-1962
 26
 Godd take-1973 (OM)
 27
 Erie -1972 (OM)
1 Gatzke NW-1962

OM DENOTES ORTHOPHOTOMAP

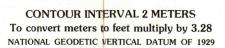
17 Mavie-1973 (OM)

			140	00 ³ 1	R 3	8 W	30' (ROSI	EAU)	der and der aus	32	R 37 W		1 450	1 a.		33	R 3	6 W	15'	ab - ab
366	at at at a star			3.68						BED LAT					Gravel Pit	the star		RLIR		
	de de		Sandpit X					BOUNDARY	RLTR	the state of the s		AKE A A			ver Pits	the state st		alle alle alle alle alle alle alle alle	at and a second at	
ally ally ally and a second se		SHALL	IWE	ST.								All All All	alle ale alle alle alle alle alle alle						ally ally ally ally ally ally ally ally	ade atte
RAIL V	ale	MAR	ALLING ALLING					The second secon	RIIR						Gates				Gravel Pit	
		359															A	380~		
							366	FOREST			ally ally and an an and an an and an an and an an and an	3749		AREA						
* 0					RL RL															
			0		NORTHWOOD	D STATE WILDI					the state state of the state state of the state state of the state of					ale ale ale	WINTER	1 376 m 1 3	March and a second seco	L.
												and the set of the set	alla alla alla alla alla alla alla all						B MA B	
362 A STATE ANAGEM	WILDLIFE ENT AREA		ALL AND					36			Ally doAlly deAllyAlly AllyAlly AllyAlly AllyAlly AllyAlly AllyAllyAlly AllyAllyAllyAllyA				ata 1/2 ata 400	ally the ally all all and all all all all all all all all all al		Allo allo allo allo allo allo allo allo		S
1										310	Alle alle Alle Alle									
	7													372 de -						375
	362				Gravel Pit 🎽	369	1	0	370				FOREST				Gravel	1 the		
2			A												Malcolm		Linder Lookout Tower	3		
C	And so	5.01		K		- / /			10 - 010 - 010		\$ {					BC		3	78	
89)	•	Grygla		Judicial	Di	tch	No 11			370	25			31 HE						
	58	36 0	1291	S				36	31 Carmel	~~~~~~~~~~~~~~~~~~~~~~~~~~~~~~~~~~~~~~~	Grave		\sim		31 Four Town					
			6		363	50		R	8			374			6				STEENERSC WILDLIFE M	N STA
PELIE STA	ATE WILDLIFT	E 360	منه مراقع مربعه ا			364		02											alle	,o, b
84 - 346 											RL.IR			All			373			
		Allow and a set of the	ste			teres with an all all all all all all all all all													Thornult	
	359				Gravel					368	ster		<u>aba</u> <u>aba</u> <u>aba</u> <u>aba</u> <u>aba</u> <u>aba</u> <u>aba</u> <u>aba</u> <u>aba</u> <u>aba</u> <u>aba</u> <u>aba</u> <u>aba</u> <u>aba</u> <u>aba</u> <u>aba</u> <u>aba</u> <u>aba</u> <u>aba</u> <u>aba</u> <u>aba</u> <u>aba</u> <u>aba</u>						A Sandpil	ts
				Alle when the second se	Pit		- <u>Mo</u> - <u>m</u>			HAMRE STATE MANAGEMENT	WILDLIFE									11/3 7/8 m
BOLL	NDARY						CARMELEE'S MANAGEMEN	36 TATE WILDLIFE				All and a second		36 370 - 44	31		ali			
	11 -				362			<u>de</u> <u>all</u> <u>all</u> <u>all</u>	Ale ute ate ale	and the second s			All and a solar an				All			
	SHALL CO		ELTRAMI CO										1 1 1 1 1 1 1 1 1 1 1 1 1 1 1 1 1 1 1	All	to the second se					
	1						Minter .							And a second sec		44	Ally and a state of the state o			0
	36	× Sandp	it	A series of the			A the set of the set o				and and and and and and and and and and and and and	All	368 36 36 36 36 36 36 36 36 36 36 36 36 36	abi abi <td>All All All All All All All All All All</td> <td></td> <td></td> <td>374</td> <td></td> <td></td>	All			374		
			DARY	And				de <u>alt</u> <u>alt</u> <u>alt</u> <u>alt</u> <u>alt</u> <u>alt</u> <u>alt</u> <u>alt</u>	Ab Ab Ab Ab		d di ante de la consecuencia de	d di d			10					
3	361	2	BOUN	Sh.		363				a site and	te alle alle alle alle alle alle alle al	0 11 11 11 11 11 11 11 11			te alle alle alle	and the second s	All and all all all all all all all all all al		Grave#Pit	Alle - Alle
5						sty/t sty/t statet			all			ele	1 1000 1000 1 1000 1000 1 1000 1000 1 1000 1000 1 1000 1000 1 1000 1000 1 1000 1000 1 1000 1000 1 1000 1000 1 1000 1000 1 1000 1000 1 1000 1000							
	7							1 								4 44 44 14 44 14 44 14 14 14 14 14 14 14				
5								he - sta					ally ally ally ally ally ally ally ally	Mr. Image: Control of the second	ale		R	Ē		
~	0 43												All	all and a solar and a	the set of			R	E Sing Contractions	
Je	Bitch	358 - 44 							MALE MALE		ally and a second secon	All	All state	and a star				ookout lower		
ose (County						alle alle alle alle alle alle alle alle	and a state of the				als ste ste ste als als als als	عاد عاد مالد مالت مالت مالت مالت مالت مالت مالت مالت						· ~ ~ ~ / ·	-
	2°	36	PENNINGTON					and and and and			Ale and a set of the s	in the set of the set	alle alle alle alle alle alle alle alle	4 4 4 4 4 4 4 4 4 4 4 4 4 4 4 4 4 4 4						atta data
×	Gravel	356		dia " " "		AMI CO			the set of	359							Gravel Ptt		AMI CO	7
2		S					Smith			Richards		Colliter Lake	wan Lake		Alle and a star and a star a s	Ally One of the second	A 7/36/	1		
R 39 W				1.	400 31	R 38 \		DJI 1:250 000			32	R 37 W		1 450			330000	DmE R 36 V	<mark>//</mark> 15′	





4 5000 0 5000 10000 15000 20000 25000

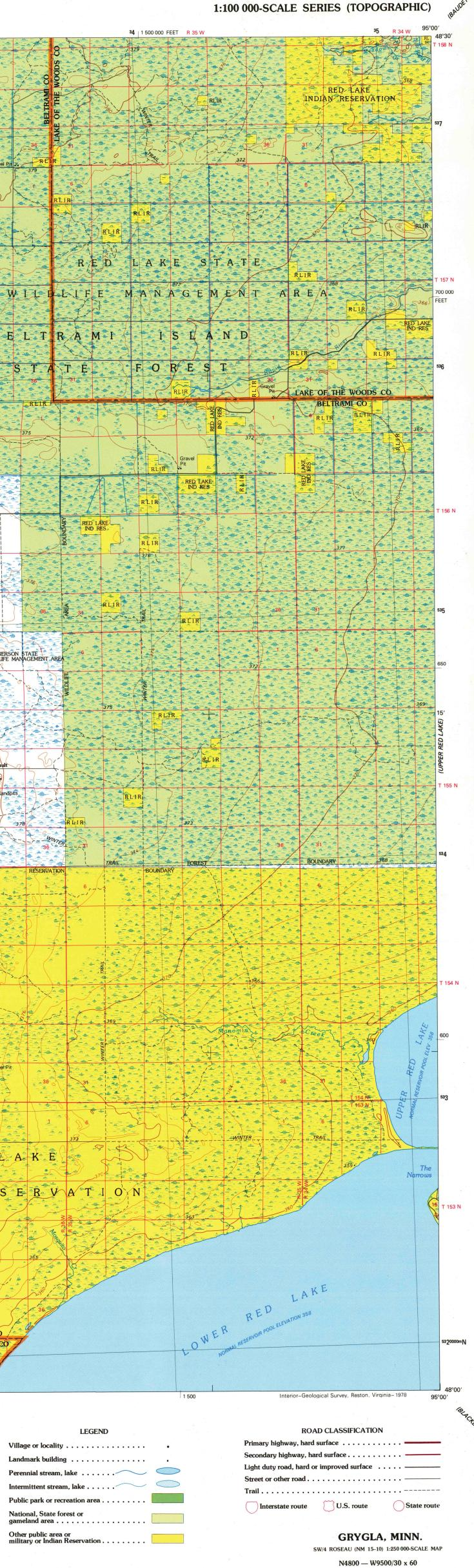






This map complies with national map accuracy standards FOR SALE BY U.S. GEOLOGICAL SURVEY. RESTON, VIRGINIA 22092

GRYGLA QUADRANGLE MINNESOTA



1977