

1°43' 30 MILS 44 MILS Mapped, edited, and published by the Geological Survey

Control by USGS and USC&GS

BM 697 .

5.2

**RBORS** TOFTE

¥ 90°45′

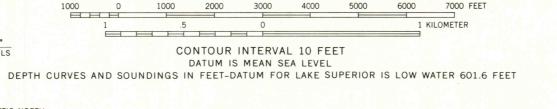
MC

Topography by photogrammetric methods from aerial UTM GRID AND 1959 MAGNETIC NORTH DECLINATION AT CENTER OF SHEET photographs taken 1957. Field checked 1959


Selected hydrographic data in Lake Superior compiled from U.S. Lake Survey Chart 97 (1958). This information is not intended for navigational purposes

Depth curves in other lakes compiled from charts furnished by Minnesota Department of Conservation

Polyconic projection. 1927 North American datum 10,000-foot grid based on Minnesota coordinate system, north zone 1000-meter Universal Transverse Mercator grid ticks, zone 15, shown in blue



THIS MAP COMPLIES WITH NATIONAL MAP ACCURACY STANDARDS FOR SALE BY U. S. GEOLOGICAL SURVEY, DENVER, COLORADO 80225, OR WASHINGTON, D. C. 20242 A FOLDER DESCRIBING TOPOGRAPHIC MAPS AND SYMBOLS IS AVAILABLE ON REQUEST



1959

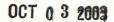
AMS 7879 II NW-SERIES V872

LUTSEN, MINN.

N4737.5-W9037.5/7.5

\_\_\_\_\_





**USGS** Library

Reston, VA.

**Topo Archive** 

ISBN 0-607-266245