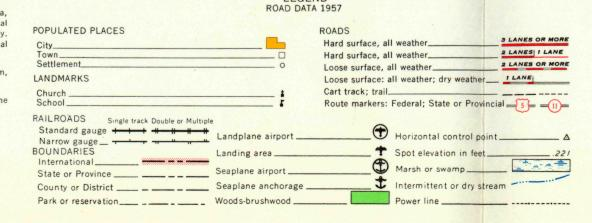



100,000-foot grid based on Minnesota coordinate system,

10,000-meter Universal Transverse Mercator grid ticks, zone

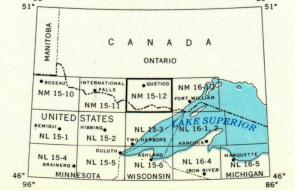


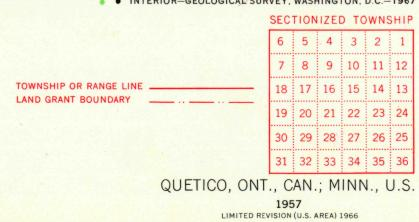


TRANSVERSE MERCATOR PROJECTION

1965 MAGNETIC DECLINATION FROM TRUE NORTH FOR THIS SHEET VARIES FROM $5^\circ(90\,$ MILS) EASTERLY FOR THE CENTER OF THE WEST EDGE TO $2^\circ(40\,$ MILS) EASTERLY FOR THE CENTER OF THE EAST EDGE.

FOR SALE BY U.S. GEOLOGICAL SURVEY, DENVER, COLORADO 80225, OR WASHINGTON, D.C. 20242







DEC 1 1966