

Topography from aerial photographs by multiplex methods Aerial photographs taken 1952. Field check 1956 Polyconic projection. 1927 North American datum 10,000-foot grid based on Missouri coordinate system, central zone 1000-meter Universal Transverse Mercator grid ticks, zone 15, shown in blue

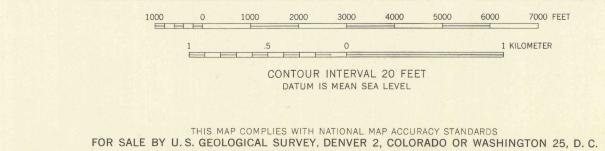
TRUE ...

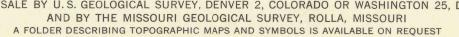
APPROXIMATE MEAN


DECLINATION, 1956

Areas covered by dashed light-blue pattern to be submerged by Table Rock Reservoir. Maximum elevation 931 feet. Normal elevation 915 feet

1.000







1956