
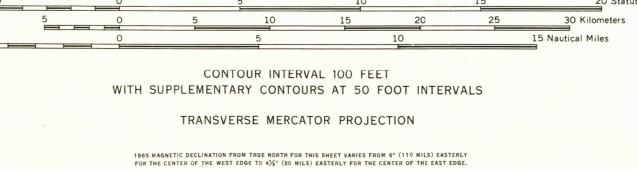


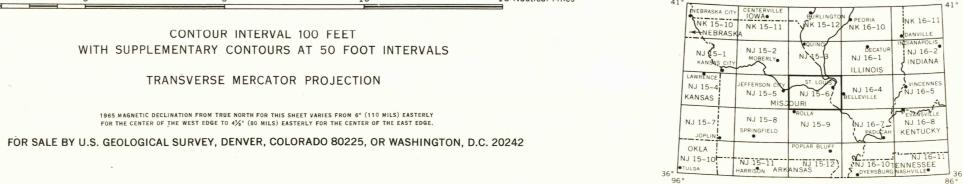
100,000-foot grids based on Missouri coordinate system, east and central zones, and Illinois coordinate system, west zone 10,000-meter Universal Transverse Mercator grid ticks, zone 15, sbown in blue


Location of geodetic control established by government agencies is shown on corresponding 1:250,000-scale Geodetic Control Diagram




Park or reservation ____ __. Woods-brushwood _









S, MISSOURI; ILLINOIS

1963 REVISED 1969