

Tho

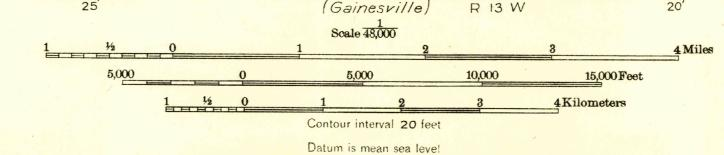
RETURN TO:

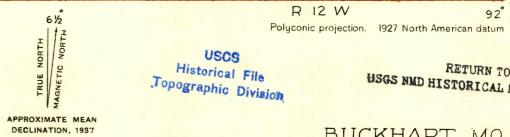
USGS NMD HISTORICAL MAP ARCHIVES

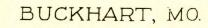
Field 92° 30' R 14 W Glenn S. Smith, Division Engineer Topography by M. J. Harden, J. B. Leachman, M. G. Handly, W. P. Metcalfe, J.T. Powell and W.D. Phillips Surveyed in 1933, 1936 and 1937

M.G.H.

J.B.L.







R 12 W