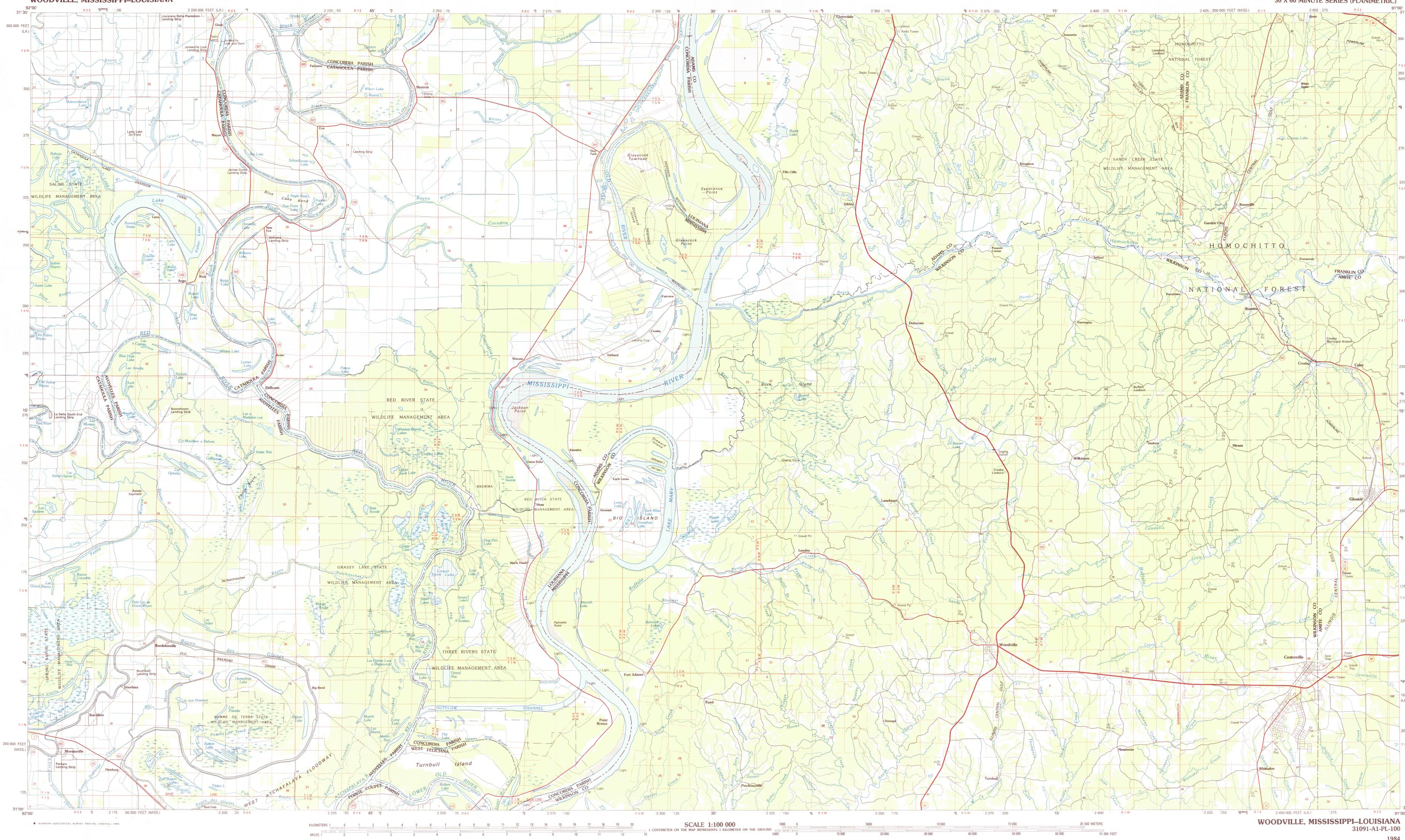
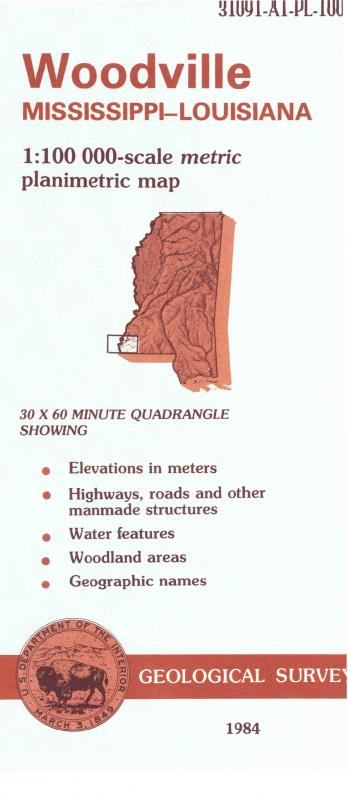
WOODVILLE, MISSISSIPPI-LOUISIANA



30 X 60 MINUTE SERIES (PLANIMETRIC)

91°00′ 31° 30′

350 000 FEET (MISS.)



Produced by the United States Geological Survey Compiled from USGS 1:24 000 and 1:62 500-scale topographic maps dated 1958-1983. Planimetry revised from aerial photographs taken 1979-1981 and other source data. Revised information not field checked. Map edited 1984


Projection and 10 000-meter grid, zone 15, Universal Transverse Mercator


25 000-foot grid ticks based on Mississippi coordinate system, west zone and Louisiana coordinate system, north zone 1927 North American Datum


To place on the predicted North American Datum 1983, move the projection lines 15 meters south and 11 meters east There may be private inholdings within the boundaries of the National or State reservations shown on this map

NATIONAL GEODETIC VERTICAL DATUM OF 1929 ELEVATIONS SHOWN TO THE NEAREST METER

THIS MAP COMPLIES WITH NATIONAL MAP ACCURACY STANDARDS







FOR SALE BY U.S. GEOLOGICAL SURVEY, DENVER, COLORADO 8022-OR RESTON, VIRGINIA 22092

Planimetric Map	Symbols
Primary highway, hard surface	
Secondary highway, hard surface	
Light duty road, principal street, hard or improved surface	
Other road or street; trail	and the set of the set of
Route marker: Interstate; U.S.; State	\square \square \square \square
Railroad: standard gage; narrow gage	
Bridge; overpass; underpass	
Tunnel: road; railroad	
Built up area; locality; elevation	• 155
Airport; landing field; landing strip	
National boundary	
State boundary	
County boundary	
National or State reservation boundary	
Land grant boundary	
U.S. public lands survey: range, township; section	
Range, township; section line: protracted	
Power transmission line; pipeline	
Dam; dam with lock	
Cemetery; building	
Windmill; water well; spring	
Mine shaft; adit or cave; mine, quarry; gravel pit	
Campground; picnic area; U.S. location monument	
Ruins; cliff dwelling	
Stream, lake: perennial; intermittent	
Rapids, large and small; falls, large and small	1000
Area to be submerged; marsh, swamp	
Land subject to controlled inundation; woodland	
Scrub; mangrove	
Orchard; vineyard	

R 2 E 91°00′ 1984

150 000 FEET