


32090-E1-TM-100

Yazoo City MISSISSIPPI-LOUISIANA 1:100 000-scale metric topographic map



30 X 60 MINUTE QUADRANGLE SHOWING

- Contours and elevations
- in meters
- Highways, roads and other manmade structures
- Water features
- Woodland areas
- Geographic names



Produced by the United States Geological Survey Compiled from USGS and MRC 1:24 000 and 1:62 500-scale topographic maps dated 1961-1964. Planimetry revised from aerial photographs taken 1979, 1981 and other source data Revised information not field checked. Map edited 1984

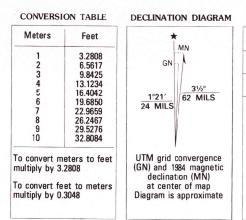
Projection and 10 000-meter grid, zone 15, Universal Transverse Mercator

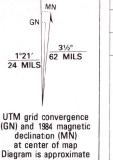
25 000-foot grid ticks based on Mississippi coordinate system, west zone 1927 North American Datum


To place on the predicted North American Datum 1983, move the projection lines 12 meters south and 9 meters east There may be private inholdings within the boundaries of the National or State reservations shown on this map

CONTOUR INTERVAL 10 METERS SUPPLEMENTARY CONTOUR INTERVAL 5 METERS NATIONAL GEODETIC VERTICAL DATUM OF 1929 ELEVATIONS SHOWN TO THE NEAREST METER

THIS MAP COMPLIES WITH NATIONAL MAP ACCURACY STANDARDS







## FOR SALE BY U. S. GEOLOGICAL SURVEY RESTON, VIRGINIA 22092

Topographic Map	Symbols
Primary highway, hard surface	
Secondary highway, hard surface	
Light duty road, principal street, hard or improved surface	
Other road or street; trail	
Route marker: Interstate; U.S.; State	$\Box \square \Box$
Railroad: standard gage; narrow gage	
Bridge; overpass; underpass	→ <u>k</u>   _
Tunnel: road; railroad	$\rightarrow$ - ( ++ (+-
Built up area; locality; elevation	• 155
Airport; landing field; landing strip	mangflamm and from manager
National boundary	
State boundary	
County boundary	
National or State reservation boundary	
Land grant boundary	
U.S. public lands survey: range, township; section	
Range, township; section line: protracted	
Power transmission line; pipeline	
Dam; dam with lock	
Cemetery; building	[ <del></del> ]
Windmill; water well; spring	
Mine shaft; adit or cave; mine, quarry; gravel pit	
Campground; picnic area; U.S. location monument	
Ruins; cliff dwelling	[]
Distorted surface: strip mine, lava; sand	and a second
Contours: index; intermediate; supplementary	///
Bathymetric contours: index; intermediate	~ ~
Stream, lake: perennial; intermittent	$\frown$
Rapids, large and small; falls, large and small	
Area to be submerged; marsh, swamp	
Land subject to controlled inundation; woodland	
Scrub; mangrove	
Orchard; vineyard	
A pamphlet describing topographic maps is ava	ilable on request

RETURN TO: USGS NMD HISTORICAL MAP ARCHIVES

4 ...