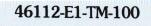
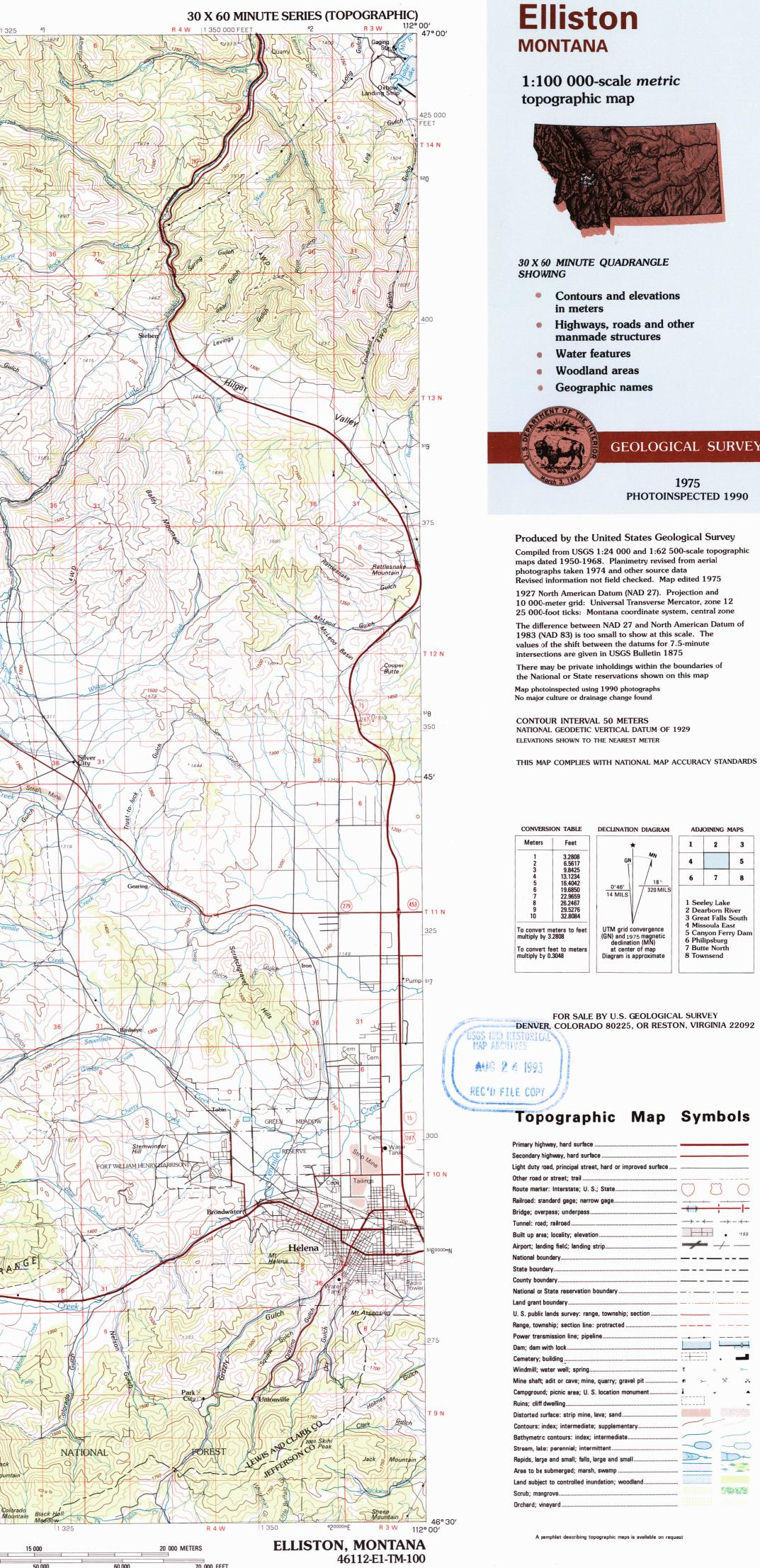


INTERIOR—GEOLOGICAL SURVEY, RESTON, VIRGINIA—1993





1927 North American Datum (NAD 27). Projection and 10 000-meter grid: Universal Transverse Mercator, zone 12 25 000-foot ticks: Montana coordinate system, central zone The difference between NAD 27 and North American Datum of 1983 (NAD 83) is too small to show at this scale. The values of the shift between the datums for 7.5-minute intersections are given in USGS Bulletin 1875 There may be private inholdings within the boundaries of the National or State reservations shown on this map Map photoinspected using 1990 photographs No major culture or drainage change found CONTOUR INTERVAL 50 METERS NATIONAL GEODETIC VERTICAL DATUM OF 1929 ELEVATIONS SHOWN TO THE NEAREST METER THIS MAP COMPLIES WITH NATIONAL MAP ACCURACY STANDARDS CONVERSION TABLE DECLINATION DIAGRAM ADJOINING MAPS

Contours and elevations

Highways, roads and other manmade structures

GEOLOGICAL SURVEY


1975

PHOTOINSPECTED 1990

in meters

Water features

Woodland areas Geographic names



## Topographic Map Symbols Primary highway, hard surface .... Secondary highway, hard surface ...... Light duty road, principal street, hard or improved surface ..... Other road or street; trail ...... $\bigcirc$ Route marker: Interstate; U. S.; State.... Railroad: standard gage; narrow gage... Bridge; overpass; underpass.... Tunnel: road; railroad...... • 155 Built up area; locality; elevation ... Airport; landing field; landing strip... National boundary ..... ... \_\_ \_ \_ \_ \_ \_ \_ \_ \_ \_ State boundary..... .... \_\_ \_ \_ \_ \_ \_ \_ \_ \_ County boundary ..... \_\_\_\_\_ National or State reservation boundary Land grant boundary... U. S. public lands survey: range, township; section Range, township; section line: protracted Power transmission line; pig Dam; dam with l Cemetery; building ... Windmill; water well; spring... Mine shaft; adit or cave; mine, quarry; gravel pit . Campground; picnic area; U. S. location monument. Ruins; cliff dwelling Distorted surface: strip mine, lava; sand ... contours: index; intermediate; supplementary, athymetric contours: index: intermediat Stream, lake: perennial; intermittent.. Rapids, large and small; falls, large and small..... 1 Area to be submerged: marsh, swamp ... Land subject to controlled inundation; woodland ...

A pamphlet describing topographic maps is available on request

1975 PHOTOINSPECTED 1990

Step 2