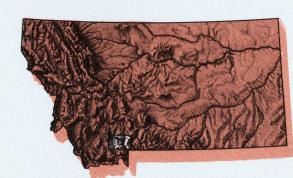
Ennis

45111-A1-TM-100


MONTANA-WYOMING

1:100 000-scale *metric* topographic map



30 X 60 MINUTE QUADRANGLE SHOWING

- Contours and elevations
- in meters Highways, roads and other
- manmade structures
- Water features
- Woodland areas
- Geographic names



Produced by the United States Geological Survey Compiled from USGS 1:24 000-scale topographic maps dated 1986-88. Planimetry revised from aerial photographs taken 1984 and other source data. Revised information not field checked. Map edited 1989 Projection and 10 000-meter grid, zone 12 Universal Transverse Mercator 25 000-foot grid ticks based on Montana coordinate system, south zone. 1927 North American Datum

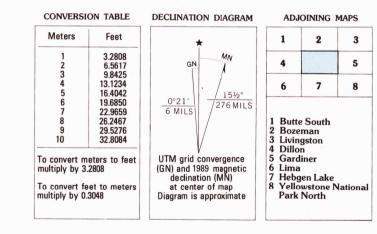
CONTOUR INTERVAL 50 METERS NATIONAL GEODETIC VERTICAL DATUM OF 1929

ELEVATIONS SHOWN TO THE NEAREST METER

There may be private inholdings within the boundaries of the National or State reservations shown on this map Where omitted, land lines have not been established

To place on the predicted North American Datum 1983 move the projection lines 11 meters north and 64 meters east

THIS MAP COMPLIES WITH NATIONAL MAP ACCURACY STANDARDS



FOR SALE BY U. S. GEOLOGICAL SURVEY, DENVER, COLORADO 80225



Topographic Map Symbols Primary highway, hard surface

Secondary highway, hard surface Light duty road, principal street, hard or improved surface Other road or street; trail Route marker: Interstate; U. S.; State.... Built up area; locality; elevation.. Airport; landing field; landing strip... National boundary.... National or State reservation boundary .. Land grant boundary..... U. S. public lands survey: range, township; section Dam; dam with lock Cemetery; building Windmill; water well; spring..... Mine shaft; adit or cave; mine, quarry; gravel pit 💌 > X Campground; picnic area; U. S. location monument...... Ruins; cliff dwelling...... Distorted surface: strip mine, lava; sand....

A pamphlet describing topographic maps is available on request

Bathymetric contours: index; intermediate..... Stream, lake: perennial; intermittent...... Rapids, large and small; falls, large and small...... Area to be submerged; marsh, swamp