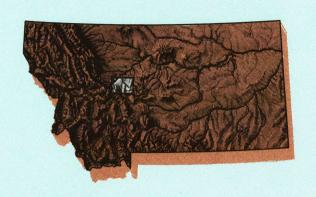
47111-A1-TM-100 **Great Falls South**

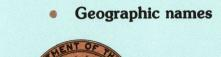
MONTANA 1:100 000-scale metric


topographic map



30 X 60 MINUTE QUADRANGLE SHOWING

- Contours and elevations
- in meters
- Highways, roads and other manmade structures
- Water features
- Woodland areas



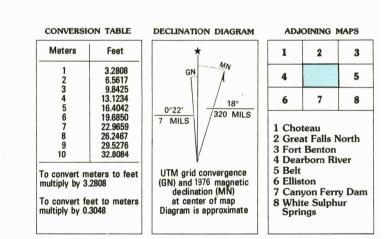



Produced by the United States Geological Survey Compiled from USGS 1:24 000 and 1:62 500-scale topographic maps dated 1949-1971. Planimetry revised from aerial photographs taken 1975 and other source data. Revised information not field checked. Map edited 1976 1927 North American Datum (NAD 27). Projection and 10 000-meter grid: Universal Transverse Mercator, zone 12 25 000-foot ticks: Montana coordinate system, central zone The difference between NAD 27 and North American Datum of 1983 (NAD 83) is too small to show at this scale. The values of the shift between the datums for 7.5-minute intersections are given in USGS Bulletin 1875 There may be private inholdings within the boundaries of the National or State reservations shown on this map Protracted land lines are dashed

CONTOUR INTERVAL 50 METERS NATIONAL GEODETIC VERTICAL DATUM OF 1929 ELEVATIONS SHOWN TO THE NEAREST METER

Map photoinspected using 1990-91 photographs
No major culture or drainage changes found

THIS MAP COMPLIES WITH NATIONAL MAP ACCURACY STANDARDS





Topographic Map Symbols

Primary highway, hard surface		
Secondary highway, hard surface		
Light duty road, principal street, hard or improved surface \ldots	***************************************	
Other road or street; trail	********	
Route marker: Interstate; U. S.; State	\bigcirc	\mathcal{I}
Railroad: standard gage; narrow gage		
Bridge; overpass; underpass		 -
Tunnel: road; railroad		$\rightarrow \rightarrow - \leftarrow$
Built up area; locality; elevation		• 155
Airport; landing field; landing strip	onnystam	/
National boundary		
State boundary		
County boundary		
National or State reservation boundary		
Land grant boundary		
U. S. public lands survey: range, township; section		
Range, township; section line: protracted		
Power transmission line; pipeline		
Dam; dam with lock		0
Cemetery; building		
Windmill; water well; spring	* 0	0
Mine shaft; adit or cave; mine, quarry; gravel pit	• ≻	× ×
Campground; picnic area; U. S. location monument	*	
Ruins; cliff dwelling	[]	
Distorted surface: strip mine, lava; sand		
Contours: index; intermediate; supplementary		
Bathymetric contours: index; intermediate		
Stream, lake: perennial; intermittent	\sim	
Rapids, large and small; falls, large and small		
Area to be submerged; marsh, swamp		when -
Land subject to controlled inundation; woodland	to him this pair that the same time the pair of the pa	
Scrub; mangrove		
Orchard; vineyard		