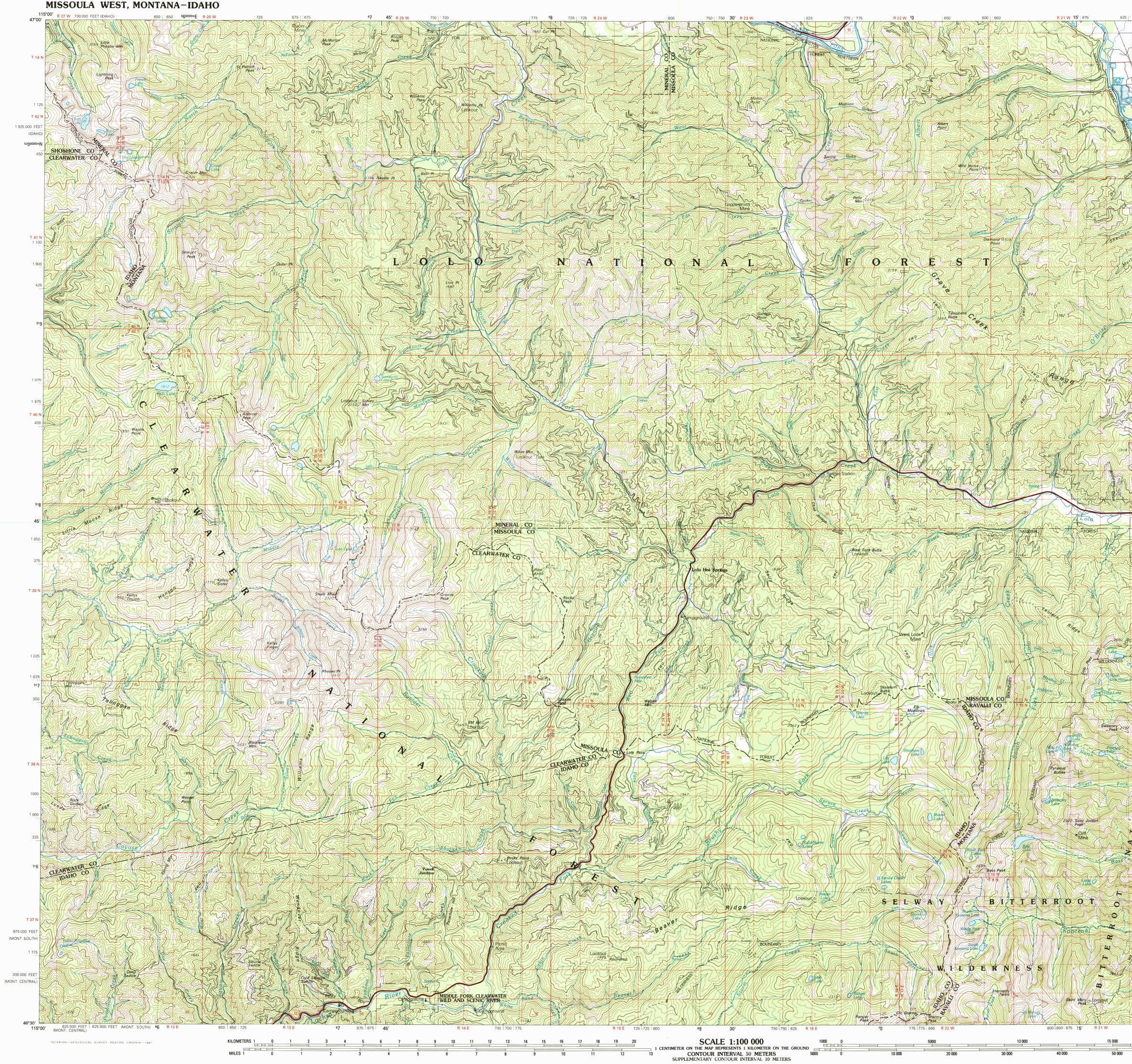
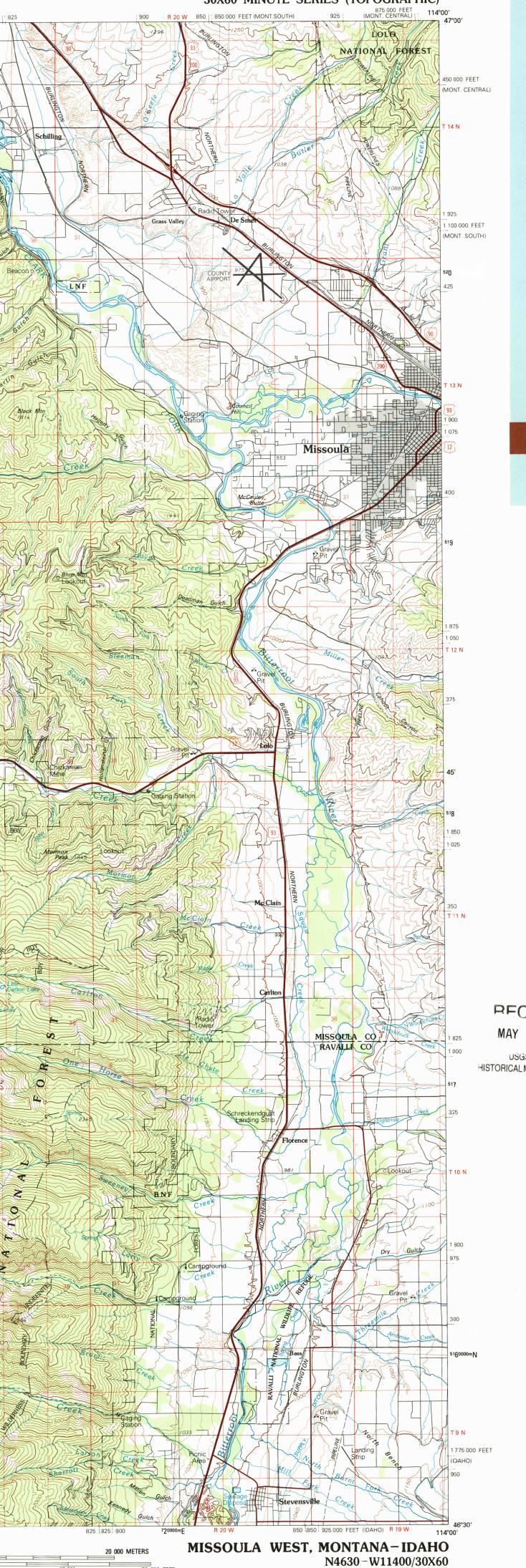
MISSOULA WEST, MONTANA-IDAHO

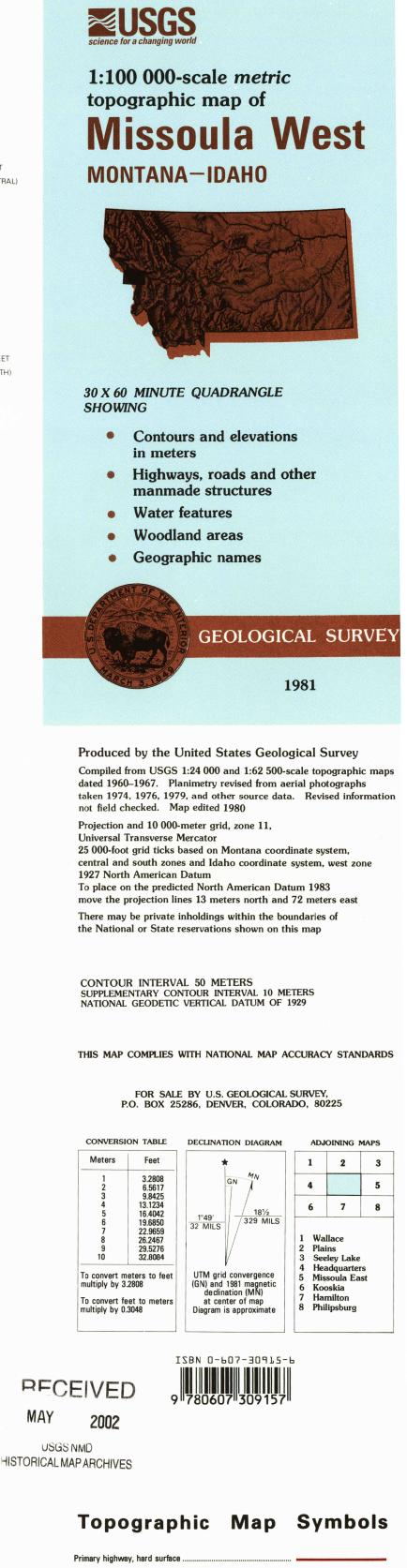






60 000

70 000 FEE



Triniary highway, hara barlabo		
Secondary highway, hard surface		
Light duty road, principal street, hard or improved surface		
Other road or street; trail		
Route marker: Interstate; U. S.; State	$\bigcirc$	3
Railroad: standard gage; narrow gage		
Bridge; overpass; underpass		1
Tunnel: road; railroad		$\rightarrow$
Built up area; locality; elevation		•
Airport; landing field; landing strip	normytheses .	
National boundary		
State boundary		
County boundary		
National or State reservation boundary		
Land grant boundary		
U. S. public lands survey: range, township; section		
Range, township; section line: protracted		
Power transmission line; pipeline		
Dam; dam with lock		
Cemetery; building	<u>[</u> ]	•
Windmill; water well; spring	× c	C
Mine shaft; adit or cave; mine, quarry; gravel pit		$\stackrel{\scriptstyle \leftarrow}{}$
Campground; picnic area; U. S. location monument	× , , , , , , , , , , , , , , , , , , ,	<del>.</del>
Ruins; cliff dwelling	-	
Distorted surface: strip mine, lava; sand		
Contours: index; intermediate; supplementary		-
Bathymetric contours: index; intermediate		_
Stream, lake: perennial; intermittent		-
Rapids, large and small; falls, large and small		
Area to be submerged; marsh, swamp	to the same time over they want the	
Land subject to controlled inundation; woodland	100000000000000000000000000000000000000	6-21
Scrub; mangrove		
Orchard; vineyard		

A pamphlet describing topographic maps is available on request

20% TOTAL RECOVERED FIBER

**1981**