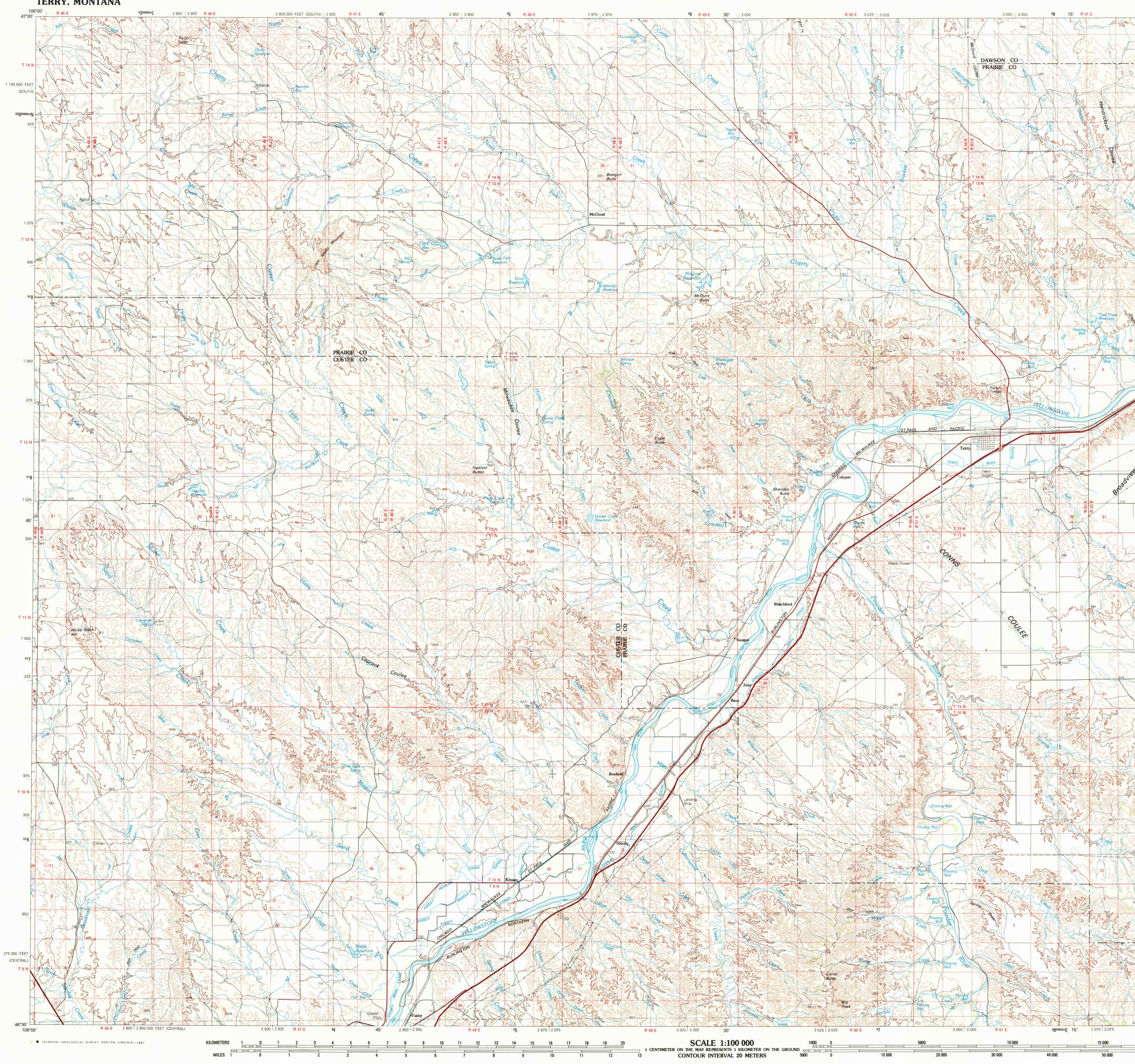
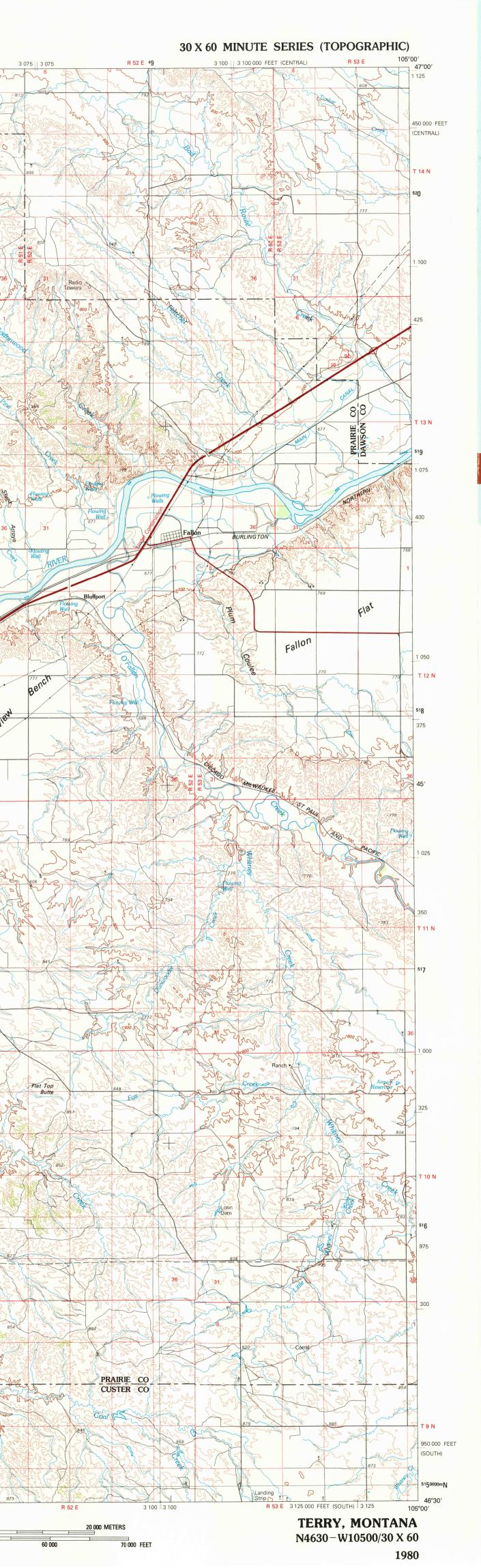
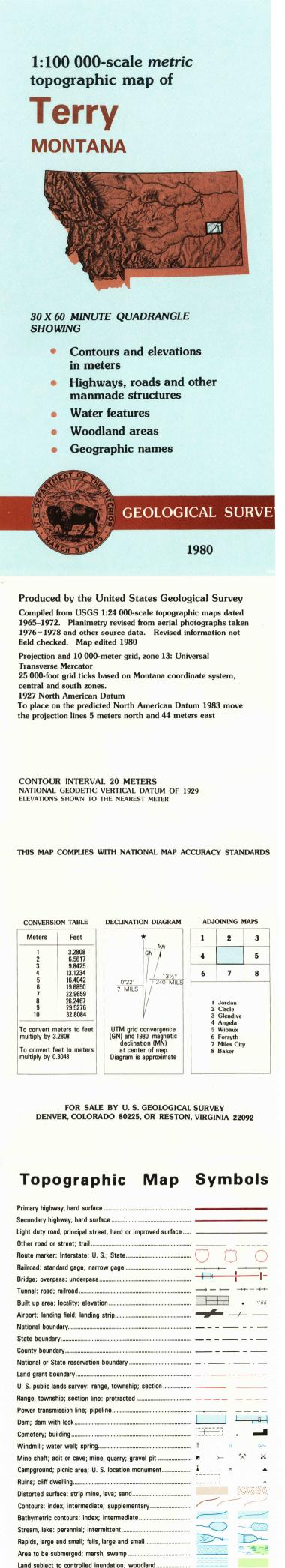
TERRY, MONTANA







A pamphlet describing topographic maps is available on request

A Star Beech

RETURN TO: USGS NMD HISTORICAL MAP ARCHIVES

Scrub; mangrove.....

Orchard; vineyard......