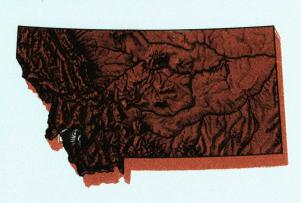
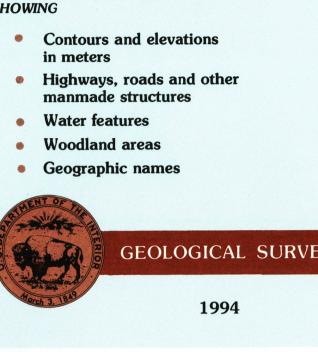


45113-E1-TM-10(

Wisdom **MONTANA-IDAHO** 1:100 000-scale metric topographic map



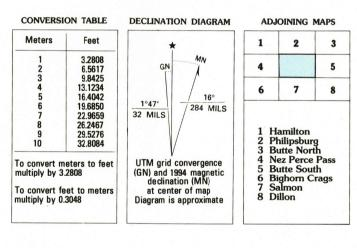
30 X 60 MINUTE QUADRANGLE SHOWING




Produced by the United States Geological Survey Compiled from USGS 1:24 000-scale topographic maps dated 1962–1988. Planimetry revised from aerial photographs taken 1990–1991 and other source data. Revised information not field checked. Map edited 1994 North American Datum of 1927 (NAD 27). Projection and 10000-meter grid: Universal Transverse Mercator, zone 12 25 000-foot ticks: Montana coordinate system south zone and Idaho coordinate system, central zone The values of the shift between NAD 27 and North American Datum of 1983 (NAD 83) for 7.5-minute intersections are obtainable from National Geodetic Survey NADCON software There may be private inholdings within the boundaries of the National or State reservations shown on this map

CONTOUR INTERVAL 50 METERS SUPPLEMENTARY CONTOUR INTERVAL 25 METERS NATIONAL GEODETIC VERTICAL DATUM OF 1929 ELEVATIONS SHOWN TO THE NEAREST METER

THIS MAP COMPLIES WITH NATIONAL MAP ACCURACY STANDARDS





Topographic Map Symbols

Primary highway, hard surface		
Secondary highway, hard surface		
Light duty road, principal street, hard or improved surface		
Other road or street; trail		
Route marker: Interstate; U. S.; State	$\bigcap $	3 (
Railroad: standard gage; narrow gage	<u> </u>	
Bridge; overpass; underpass	*	.
Tunnel: road; railroad		-+
Built up area; locality; elevation		
Airport; landing field; landing strip	magline	+
National boundary		
State boundary		
County boundary		
National or State reservation boundary		
Land grant boundary		
U. S. public lands survey: range, township; section		
Range, township; section line: protracted		
Power transmission line; pipeline		
Dam; dam with lock		
Cemetery; building	[]	
Windmill; water well; spring		
Mine shaft; adit or cave; mine, quarry; gravel pit		×
Campground; picnic area; U. S. location monument	ا →	
Ruins; cliff dwelling	[]	
Distorted surface: strip mine, lava; sand		
Contours: index; intermediate; supplementary		
Bathymetric contours: index; intermediate	-	-
Stream, lake: perennial; intermittent	\sim	
Rapids, large and small; falls, large and small		D
Area to be submerged; marsh, swamp		
Land subject to controlled inundation; woodland	I have been only only and the limit of the providence of the second seco	
Scrub; mangrove		S. Strate
Orchard; vineyard		

A pamphlet describing topographic maps is available on request

