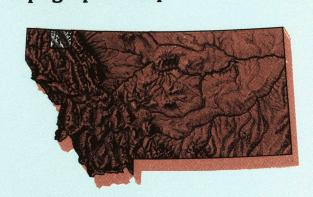



Yaak River

1:100 000-scale metric topographic map



30 X 60 MINUTE QUADRANGLE

- Contours and elevations
- in meters
- Highways, roads and other manmade structures
- Water features
- Water featuresWoodland areas
- Geographic names



Produced by the United States Geological Survey Compiled from USGS 1:24 000-scale topographic maps dated 1963.

1927 North American Datum (NAD 27). Projection and 10 000-meter grid: Universal Transverse Mercator, zone 11 25 000-foot ticks: Montana coordinate system, north zone The difference between NAD 27 and North American Datum of

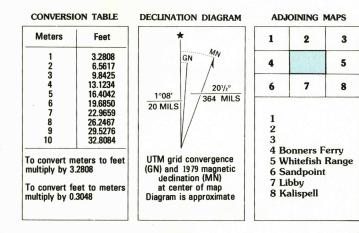
The difference between NAD 27 and North American Datum of 1983 (NAD 83) is too small to show at this scale. The values of the shift between the datums for 7.5-minute intersections are given in USGS Bulletin 1875

There may be private inholdings within the boundaries of the National or State reservations shown on this map

Protracted land lines are dashed Map photoinspected using 1990 photographs No major culture or drainage changes found

CONTOUR INTERVAL 50 METERS
NATIONAL GEODETIC VERTICAL DATUM OF 1929
ELEVATIONS SHOWN TO THE NEAREST METER

THIS MAP COMPLIES WITH NATIONAL MAP ACCURACY STANDARDS



ISBN # 0607327189 MT 100

780607<sup>13</sup>27182

Topographic Map Symbols

JRVEY, DENVER, COLORADO 80225

Secondary highway, hard surface

Light duty road, principal street, hard or improved surface

Other road or street; trail

Route marker: Interstate; U. S.; State.

Railroad: standard gage; narrow gage.

Bridge; overpass; underpass.

Tunnel: road; railroad

Built up area; locality; elevation

Airport; landing field; landing strip.

National boundary.

County boundary.

Land grant boundary.

U. S. public lands survey: range, township; section

Range, township; section line: protracted

Power transmission line; pipeline.

Dam; dam with lock.

Cemetery; building

Windmill; water well; spring.

Mine shaft; adit or cave; mine, quarry; gravel pit

Campground; picnic area; U. S. location monument.

Ruins; cliff dwelling.

Distorted surface: strip mine, lava; sand.

Contours: index; intermediate; supplementary.

Bathymetric contours: index; intermediate.

Stream, lake: perennial; intermittent.

Rapids, large and small; falls, large and small

Area to be submerged; marsh, swamp

Land subject to controlled inundation; woodland.

Scrub; mangrove.

Orchard; vineyard.

A pamphlet describing topographic maps is available on request

RETURN TO: