

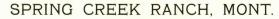
DATUM IS MEAN SEA LEVEL

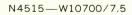
THIS MAP COMPLIES WITH NATIONAL MAP ACCURACY STANDARDS FOR SALE BY U.S. GEOLOGICAL SURVEY, DENVER, COLORADO 80225, OR WASHINGTON, D.C. 20242

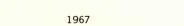
A FOLDER DESCRIBING TOPOGRAPHIC MAPS AND SYMBOLS IS AVAILABLE ON REQUEST

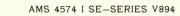
1°28' 26 MILS 276 MILS 10,000-foot grid based on Montana coordinate system, south zone 1000-meter Universal Transverse Mercator grid ticks, zone 13, shown in blue UTM GRID AND 1967 MAGNETIC NORTH DECLINATION AT CENTER OF SHEET Fine red dashed lines indicate selected fence lines













AUG 9 1971