



North American Datum of 1927 (NAD 27). Projection: Montana coordinate system, south zone (Lambert conformal conic). 10 000-foot ticks: Montana coordinate system, south zone and Idaho coordinate system, west zone Blue 1000-meter Universal Transverse Mercator ticks, zone 11 North American Datum of 1983 (NAD 83) is shown by dashed corner ticks The values of the shift between NAD 27 and NAD 83 for 7.5-minute intersections are obtainable from National Geodetic Survey NADCON software Non-National Forest System lands within the National Forest Inholdings may exist in other National or State reservations This map is not a legal land line or ownership document. Public lands are subject to change and leasing, and may have access restrictions; check with local offices. Obtain permission before entering private lands Protracted Blocks (PB) are unsurveyed land of uncertain acreage



1000



METERS

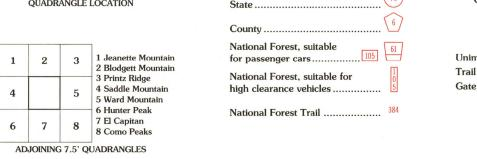
CONTOUR INTERVAL 40 FEET


NATIONAL GEODETIC VERTICAL DATUM OF 1929 TO CONVERT FROM FEET TO METERS, MULTIPLY BY 0.3048

1000

2000

0







NIMA 3176 III NW-SERIES V894