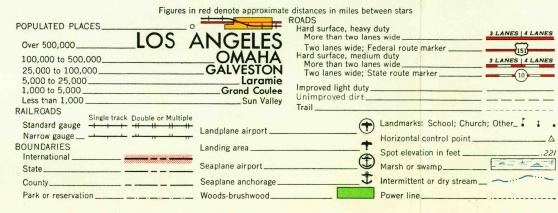
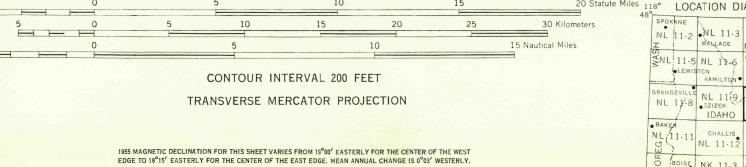


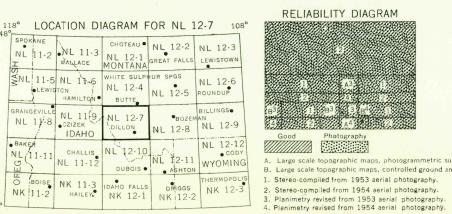
detail revised by photo-planimetric methods. Horizontal and vertical control by USGS, USC&GS and USFS. Photography field annotated 1955. Minor corrections by U.S. Geological Survey 1962.

100,000-foot grids based on Montana coordinate system, south zone and Idaho coordinate system, central zone 10,000-meter Universal Transverse Mercator grid ticks, zone 12, shown





FOR SALE BY U.S. GEOLOGICAL SURVEY, DENVER 25, COLORADO OR WASHINGTON 25, D.C.



A. Large scale topographic maps, photogrammetric survey, 1950-52.
B. Large scale topographic maps, controlled ground and photogrammetric survey, 1952.
Stereo-compiled from 1953 aerial photography.

7 8 9 10 11 12 18 17 16 15 14 13 19 20 21 22 23 24 0 29 28 27 26 25 1 32 33 34 35 3 TOPOGRAPHIC DIVISIONILLON, MONTANA; IDAHO