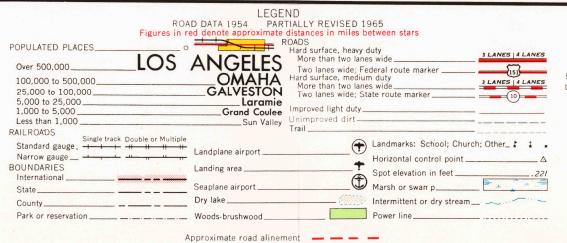
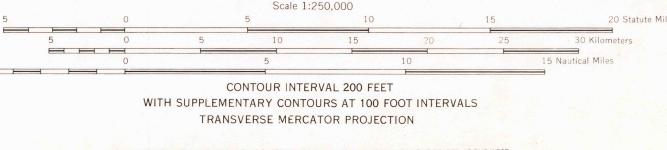


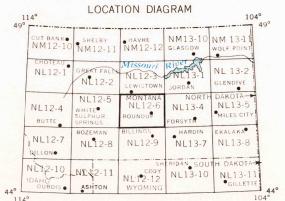
Prepared by the Army Map Service (AJART), Corps of Engineers, U.S. Army, Washington, D.C. Compiled in 1955 by photogrammetric methods. Horizontal and vertical control by USGS, USC&GS and USCE. Aerial photography 1953. Photography field annotated in 1954. Limited revision by U.S. Geological Survey 1965.


100,000-foot grids based on Montana coordinate system, south and central zones 10,000-meter Universal Transverse Mercator grid ticks, zone 12, shown





1960 MAGNETIC DECLINATION FOR THIS SHEET VARIES FROM 18°00' EASTERLY FOR THE CENTER OF THE WEST EDGE TO 16°45' EASTERLY FOR THE CENTER OF THE EAST EDGE. MEAN ANNUAL CHANGE IS 0°02' WESTERLY. FOR SALE BY U.S. GEOLOGICAL SURVEY, DENVER, COLORADO 80225, OR WASHINGTON, D.C. 20242 A FOLDER DESCRIBING TOPOGRAPHIC MAPS AND SYMBOLS IS AVAILABLE ON REQUEST





31 32 33 34 35 36 ROUNDUP, MONTANA 744 1954 7,445