

Plymouth NORTH CAROLINA

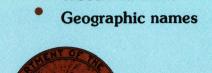
1:100 000-scale metric topographic map




35076-E1-TM-100

30 X 60 MINUTE QUADRANGLE SHOWING

- Contours and elevations in meters
- Highways, roads and other manmade structures
- Water features
- Woodland areas






Produced by the United States Geological Survey Compiled from USGS 1:24 000-scale topographic maps dated 1950-1983. Planimetry revised from aerial photographs taken 1982-83 and other source data. Revised information not field checked. Map edited 1985 Projection and 10 000-meter grid, zone 18, Universal Transverse Mercator 25 000-foot grid ticks based on North Carolina coordinate system 1927 North American Datum To place on the predicted North American Datum 1983, move the projection lines 12 meters south and 29 meters west There may be private inholdings within the boundaries of

CONTOUR INTERVAL 5 METERS SUPPLEMENTARY CONTOUR INTERVAL 2.5 METERS. NATIONAL GEODETIC VERTICAL DATUM OF 1929 ELEVATIONS SHOWN TO THE NEAREST METER

THIS MAP COMPLIES WITH NATIONAL MAP ACCURACY STANDARDS



FOR SALE BY U.S. GEOLOGICAL SURVEY
COLORADO 80225, OR RESTON, VIRGINIA 22092

A pamphlet describing topographic maps is available on request