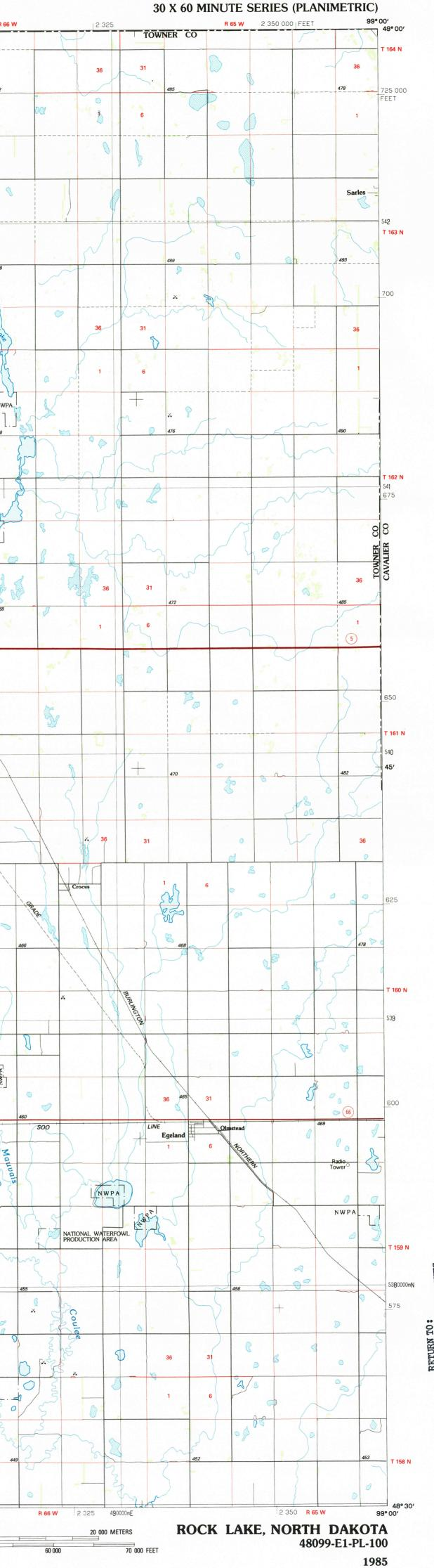


			R 6	39 W 2	2 225 46	6		30' C	ANADA		2 250 R 68 1	N	47	1			2 275		R 67 W			48	15′	2 300	MANITO	BA R 66 W
			~	1.			5	UNITE	ED STATE	S	<i>4</i> ,	-		×	31	153	69	Port of Entr U S Custom	5			- 1	31		NORTH DA	акота Р
,	554		19.			36	31 532		~		~~~~ ©	596		_ 30		- Frank	471		~~~~~~~~~~~~~~~~~~~~~~~~~~~~~~~~~~~~~~~	× ×	465	36			0	472
				1 	55	~1	6	ŕ		~	0° ° °	1	c	Julee	6	~	~			* **	X		Coulee			
1. 2	* 5	-52		No. Contraction of the second se	1 1 1 1 1 1 1 1 1 1 1 1 1 1 1 1 1 1 1	0			Je -			Ga Sta	ging				6	Pound	* , &							- 0
لر	0	N.	OF .				8 8	5	The second						Hansbor		K	Pound Lake		1	and the second s					
		\$				ROLETTE	TOWNER	, °,	2	•	\sim	1			i. J.		Zh			- (
Z	559			-			541		8	1		512		,	~~~~~~~~~~~~~~~~~~~~~~~~~~~~~~~~~~~~~~~		482	No start	M	NWPA bore Lake	471		Mauvais			468
>			8			36	31	B		Ð		Ø		36	31	-		BURLINGTON	- Ja	/		36	31	1		Rock
>	-		6 4		}	1	6		r	0	<u> </u>	1		1	6		~~=			1	2	1 (6			
	7		57·-					100		~	Armo	Lake		~~	<u>+</u>	69 Armourd	ale	5			\. 		N W R	N W P		NWPA
1		Rolla	· · · ·	<u> </u>	~	540	2 McLaug Lake	hlin		5	27		281	5	4			NATION	AL WILDLIFE	PA	471	1	RL			468
Sew Disp	age osal	Rolla						NAL WATE		7	$\left\{ \begin{array}{c} \\ \end{array} \right\}$		N. S.		2 1 1 1 1 1 1 1 1 1 1 1 1 1 1 1 1 1 1 1	E.V		6 10	Co	NORTHERN	87	0		· .		
)	×		-				2			3	5	Per	2	\sim	2								~	(•1	
	NWPA			8	5	ę		~	A	~	5				2				12m	~~~	1			- ß		EUGE
	30				*	36	31	h				~		36	31	506			۵ ۲۲	K	479		31	ROCK	SHE CORE 9	
	-		•			539	6		× Bi	5	528	1	<	1	6	500			28 C	2		1		ATION		468
3	1				·6 = %	BURLINGTON		***			.*. {		~		52	LT.	25		2		8					
10.A.			77	•				2			~~~~~~~~~~~~~~~~~~~~~~~~~~~~~~~~~~~~~~~	2	Q		/-				$\sum_{i=1}^{n}$			010		41,7		<u>Ars</u>
-		· · ·		s r					.]0	2			2	Co.	V	- 5	1-		R							
+	C		-		539		28	\mp	NORTHERN	528	- [[Coulee	2	506	-	~	~	S.	479			LIFE AKEA	RAILROAD	469
~(-	8	, r		0 F	J.		IEAN		• •				<u>г</u>	_	5	2	0 <u>,</u> 2	}	0		BRUMB	Brumbo Pool	04	
\mathcal{A}	1 -	~~~~~~~~~~~~~~~~~~~~~~~~~~~~~~~~~~~~~~~	- Z -	-		36	31			X	Perth	© 		36	31	0	2					36	31		*	
	6	ت ۳ ¹⁰ ع	-			i i i i i i i i i i i i i i i i i i i		1	6		Perth	{		2	*		6	7 - 2	~	La .	A .			1 Sale	6	
522	,	*				528	•	-			519	Y	3	$\sum_{i=1}^{n}$	8	S-4	96	~ ~	25		\sum	NATION	SNY AL WILDLIF	DER LAKE E REFUGE	Lake	e e
		•	~~~~~~~~~~~~~~~~~~~~~~~~~~~~~~~~~~~~~~~	ž	7				5	5	9 (*5)*		U.		^	2	₽ ₽ ₽		r. Z		2	~~				
30		e de			6	}		3 1-4		2			F	\mathbb{Z}	}	3	© ,			8		a ₀	=			SLNWR
~	~			Γ		- A	F	the second secon				F	1		}	0	2	-					281	<i>©</i>		
	31 M					~~~~~~~~~~~~~~~~~~~~~~~~~~~~~~~~~~~~~~~		36	31	1	15	/		-	\mathcal{T}	36	31			r) (> 0	S		0	9 0 0 0 0 0 0 0 0 0 0 0 0 0 0 0 0 0 0 0	. Mwn
1 -		/lo	66			515				•	497	~~~~~~~~~~~~~~~~~~~~~~~~~~~~~~~~~~~~~~~		-	Lyster Field Bisbee	477	Big Coulee Dam		,) - ~	471	66	-	» •	Arndt	, 	Wy.
	6)	<u>_</u>		5	SC			jate 6	LIN	Έ <u>,</u> ,,,		3		24	1 Sew Disp	age osal	The last	Sig	5	~			,	6	Mauvais
_	$\left\{ \right\}$										5			2		-			ζ					T-	e de la compañía de la	D Js
	1	~~~~~~~~~~~~~~~~~~~~~~~~~~~~~~~~~~~~~~~	End		(E		$\left\{ \right\}$			5		2	2	2	~		128	Meton	mer of the second secon	sur	~		Ju-	Zen	2
499			z			493			_		485		2	La			مىر		ni	×	• 7	Could 46	e e e e e e e e e e e e e e e e e e e	5		hr
	-	-	~	Sa					- ~_	۵	Landing	•		R	<u> </u>	~	72 			2007	Cons	idine	3	0	5	
2	31		2	}				36 8	31	<u>ر</u>	~~~~~~~~~~~~~~~~~~~~~~~~~~~~~~~~~~~~~~~			, J		36	31	~	~	~~~~~~~~~~~~~~~~~~~~~~~~~~~~~~~~~~~~~~~	4	NORTHER	2	36	31	
	6		6				PIERC		6	-				-		£	6		Z	Sand B	<u>r</u>			NAT	TONAL WATE PRODUCTION 6	
			1		22			5	~~~~~~~~~~~~~~~~~~~~~~~~~~~~~~~~~~~~~~~	Ø	•	}		P	C (,	8	-	Ø	wind a			~			~~~~~~~~~~~~~~~~~~~~~~~~~~~~~~~~~~~~~~
490	623	0	-		×	478			}	٢	473	2				- 4	60			en z		454 NRF	S.	0	Z	281)
		x		17	R 69 W	16 NWP	A	30'	NE.	2 250		R 68	<u>}</u>	47	ſ	2 2	275	- {	17	F 67 1	· · · · · · · · · · · · · · · · · · ·	48	2 30015'	-		<u> </u>
6 1 10	17	18 	19	20 ∃	1 CENTI		SCALE THE MAP REP) 000 kilometer				0		<u> </u>		5000	20 000			10 000		40 000	E	15 000	H
												5 17 18 19 20 SCALE 1:100 000 1000 0 5000 10 000 10 000 10 00 50 000 10 00 50 000 10 00 10 00 10 00 50 000 50 000 10 00 10 00 10 00 10 00 50 000 50 000 50 000 10 00 10														




Rock Lake NORTH DAKOTA

1:100 000-scale planimetric map



30 X 60 MINUTE QUADRANGLE SHOWING

- Elevations in meters
- Highways, roads and other
- manmade structures • Water features
- Woodland areas
- Geographic names



Produced by the United States Geological Survey Compiled from USGS 1:24 000-scale topographic maps dated 1955-1971. Planimetry revised from aerial photographs taken 1981 and other source data. Revised information not field checked. Map edited 1985

Projection and 10 000-meter grid, zone 14, Universal Transverse Mercator

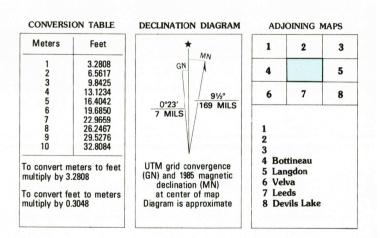
25 000-foot grid ticks based on North Dakota coordinate system, north zone

1927 North American Datum To place on the predicted North American Datum 1983, move

the projection lines 3 meters north and 30 meters east There may be private inholdings within the boundaries of the National or State reservations shown on this map

NATIONAL GEODETIC VERTICAL DATUM OF 1929 ELEVATIONS SHOWN TO THE NEAREST METER

THIS MAP COMPLIES WITH NATIONAL MAP ACCURACY STANDARDS



FOR SALE BY U.S. GEOLOGICAL SURVEY DENVER, COLORADO 80225, OR RESTON, VIRGINIA 22092

Topographic Map Symbols



Primary highway, hard surface		
Secondary highway, hard surface		
Light duty road, principal street, hard or improved surface		
Other road or street; trail		
Route marker: Interstate; U.S.; State	$\bigcirc $	7 (
Railroad: standard gage; narrow gage		
Bridge; overpass; underpass	→ <mark></mark>	1
Tunnel: road; railroad		\rightarrow - · (
Built up area; locality; elevation		• 1
Airport; landing field; landing strip		
National boundary		
State boundary		
County boundary		
National or State reservation boundary	_ · · .	
Land grant boundary		
U.S. public lands survey: range, township; section		
Range, township; section line: protracted		
Power transmission line; pipeline		
Dam; dam with lock		
Cemetery; building	[]	
Windmill; water well; spring	ž •	0
Mine shaft; adit or cave; mine, quarry; gravel pit		*
Campground; picnic area; U.S. location monument	×	
Ruins; cliff dwelling	L	
Distorted surface: strip mine, lava; sand		
Contours: index; intermediate; supplementary		
Bathymetric contours: index; intermediate		
Stream, lake: perennial; intermittent	\sim	
Rapids, large and small; falls, large and small		5
Area to be submerged; marsh, swamp		<u>16</u>
Land subject to controlled inundation; woodland	The second secon	
Scrub; mangrove		XEBX R
Orchard; vineyard		

A pamphlet describing topographic maps is available on request

for ways a