


Stump Lake NORTH DAKOTA


1:100 000-scale metric topographic map



47098-E1-TM-100

30 X 60 MINUTE QUADRANGLE SHOWING

- Contours and elevations
- in meters
- Highways, roads and other manmade structures
- Water features
- Woodland areas
- Geographic names



1985 PHOTOINSPECTED 1990

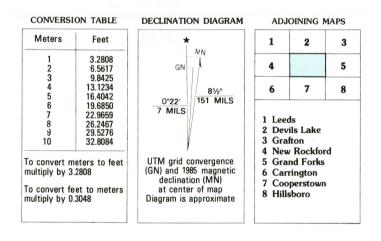
Produced by the United States Geological Survey Compiled from USGS 1:24 000-scale topographic maps dated 1949-1975. Planimetry revised from aerial photographs taken 1981 and other source data. Revised information not field checked. Map edited 1985

Projection and 10 000-meter grid, zone 14, Universal Transverse Mercator 25 000-foot grid ticks based on North Dakota coordinate system, north zone 1927 North American Datum To place on the predicted North American Datum 1983, move

the projection lines 4 meters north and 28 meters east There may be private inholdings within the boundaries of the National or State reservations shown on this map Map photoinspected using 1990 photographs No major culture or drainage changes found

CONTOUR INTERVAL 5 METERS NATIONAL GEODETIC VERTICAL DATUM OF 1929 ELEVATIONS SHOWN TO THE NEAREST METER

THIS MAP COMPLIES WITH NATIONAL MAP ACCURACY STANDARDS



FOR SALE BY U.S. GEOLOGICAL SURVEY DENVER, COLORADO 80225, OR RESTON, VIRGINIA 22092

Topographic Map Symbols

Route marker: Interstate; U.S.; State • 155 Airport; landing field; landing strip. County boundary.... National or State reservation boundary.... Land grant boundary..... U.S. public lands survey: range, township; section ... Range, township; section line: protracted..... Area to be submerged; marsh, swamp..... Land subject to controlled inundation; woodland...

A pamphlet describing topographic maps is available on request



PHOTOINSPECTED 1990

