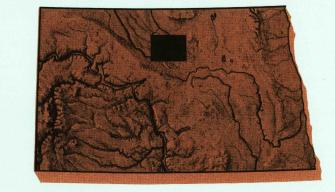
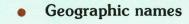



1:100 000-scale metric topographic map of **NORTH DAKOTA** 



30 X 60 MINUTE QUADRANGLE SHOWING

- Contours and elevations
- in meters
- Highways, roads and other
- manmade structures
- Water features
- Woodland areas





field checked. Map edited 1980

Projection and 10 000-meter grid, zone 14,

Produced by the United States Geological Survey Compiled from USGS 1:24 000-scale topographic maps dated 1948-1958. Planimetry revised from aerial photographs

Universal Transverse Mercator 25 000-foot grid ticks based on North Dakota coordinate system, 1927 North American Datum To place on the predicted North American Datum 1983 move the projection lines 4 meters north and 32 meters east There may be private inholdings within the boundaries of

taken 1977 and other source data. Revised information not

CONTOUR INTERVAL 10 METERS SUPPLEMENTARY CONTOUR INTERVAL 5 METERS NATIONAL GEODETIC VERTICAL DATUM OF 1929 ELEVATIONS SHOWN TO THE NEAREST METER

the National or State reservations shown on this map

THIS MAP COMPLIES WITH NATIONAL MAP ACCURACY STANDARDS

Meters	Feet	<b>*</b>	1	2	3
1 2	3.2808 6.5617	GN MN	4		5
3 4 5 6	9.8425 13.1234 16.4042	1°07′ 11° 11° 11° 11° 11° 11° 11° 11° 11° 11	6	7	8
7 8	19.6850 22.9659 26.2467	1°07′ 20 MILS /196 MILS	1 Mohall		
9 10	29.5276 32.8084	V	2 Bot	tineau	
To convert meters to feet multiply by 3.2808 To convert feet to meters multiply by 0.3048		UTM grid convergence (GN) and 1980 magnetic declination (MN) at center of map Diagram is approximate	4 Minot 5 6 Garrison 7 Drake 8 New Rockford		

FOR SALE BY U. S. GEOLOGICAL SURVEY, DENVER, COLORADO 80225 OR RESTON, VIRGINIA 22092

## Topographic Map Symbols

Primary highway, hard surface...... Secondary highway, hard surface...... Light duty road, principal street, hard or improved surface .... Other road or street; trail..... Route marker: Interstate; U.S.; State .... Railroad: standard gage; narrow gage..... Bridge; overpass; underpass .....  $\rightarrow$   $\rightarrow$   $\rightarrow$   $\rightarrow$   $\rightarrow$ Tunnel: road; railroad..... • 155 Built up area; locality; elevation .... Airport; landing field; landing strip.... County boundary..... National or State reservation boundary... Land grant boundary.... Windmill; water well; spring..... Mine shaft; adit or cave; mine, quarry; gravel pit...... 

✓ ✓ ✓ ✓ ✓ Campground; picnic area; U.S. location monument...... Ruins; cliff dwelling.... Distorted surface: strip mine, lava; sand ...... Contours: index; intermediate; supplementary..... Bathymetric contours: index; intermediate ..... Stream, lake: perennial; intermittent..... Rapids, large and small; falls, large and small.....

A pamphlet describing topographic maps is available on request