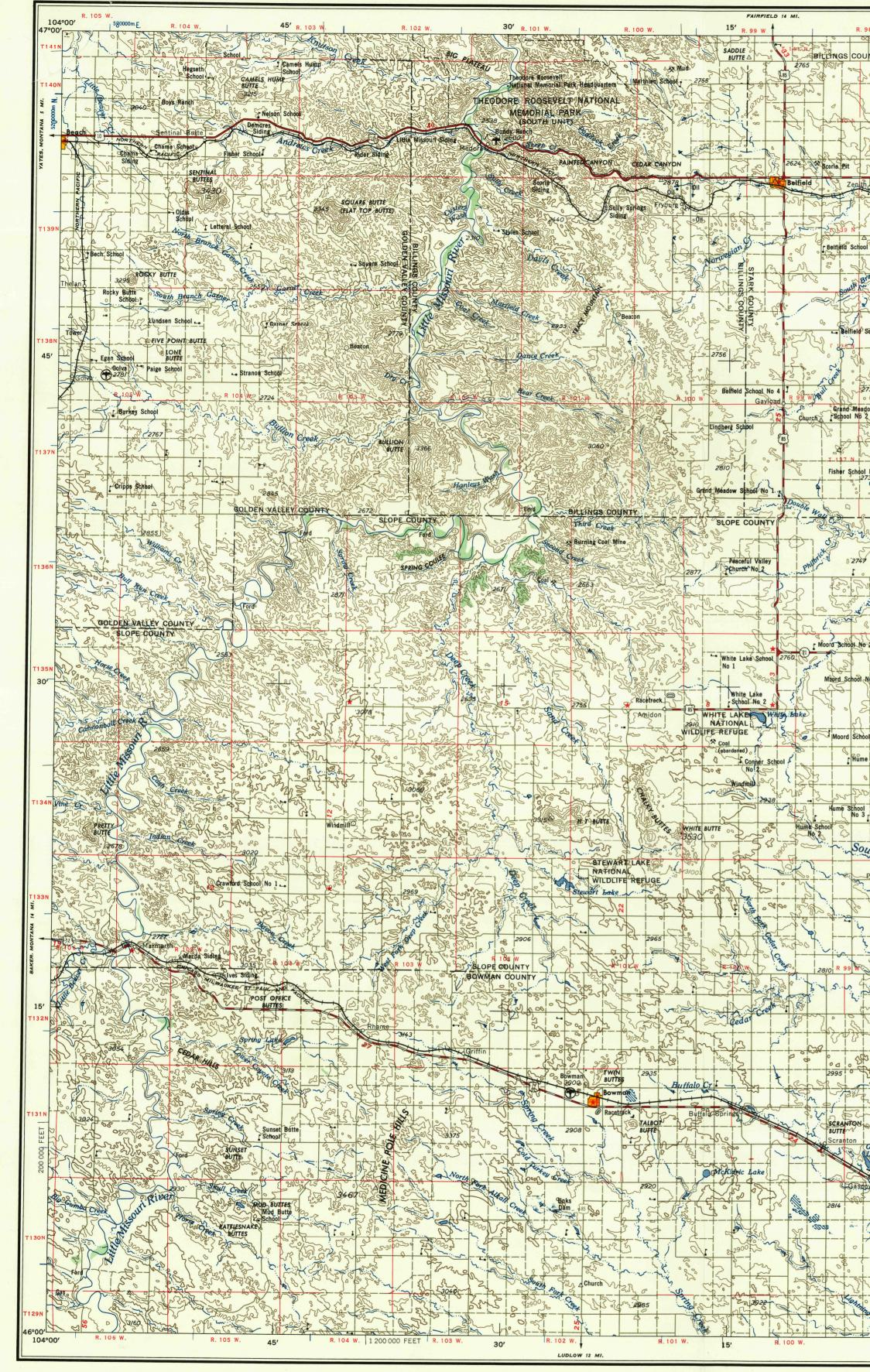
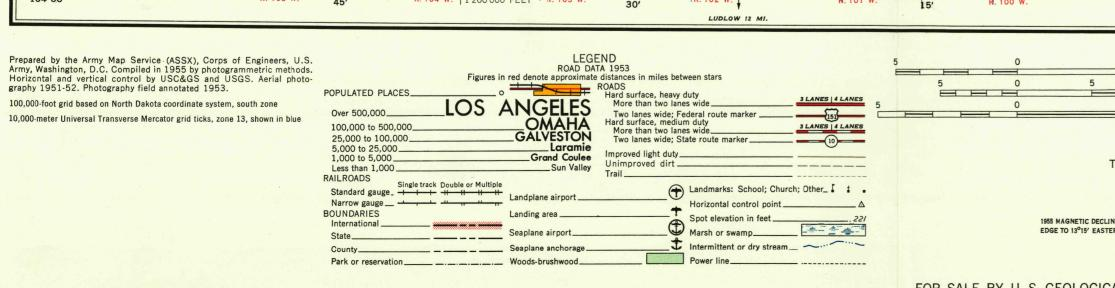
WESTERN UNITED STATES 1:250,000





DICKINSON

	MANNING 16 MI.			MARSHALL 10 MI.	15/	
98 W. 103°00' R. 97 W.	R. 96 W. 45'	R. 94 W.	30' R. 93 W	R. 92 W.	15' R. 91 V	The series of the
UNTY STARK COUNTY	HALL BUNN COUNTY (55 CA Sta	A CARACTER CON		And the start	and the second	MERCER COUNTS
Fradec School No 6			22 2 2 2 2 2 2 2 2 2 2 2 2 2 2 2 2 2 2	The start of a	2271 82 2200	
Hradec School Ne 5 No 4	Green River Scher	- 15 vo 00 84 771	and the state of the state	ALL ST CALL	Farmers	Alley School No.5 1
No the the the second s	Green River School 2 2560 00 0° Contraction	2000 - 200 -	Alpha School Moos	New Stand	School School	2/30
Thingthe School No 3-14		Alpha School No 3 -	the second in the second secon	de la		A Charles And A Charles
2795 2530 North 2795	The care of the and the start	Sur Bour > Con	* 620° L	S Store Stroke	and to a local state of the second state of th	4003 OBTHERN PACIFIC
AND 20 00 Die Provisi	Chickinson Star	N 1 1 1 1 1 2 2 2 2 2 1	Boyle Siding	2410 11 101	BUTT STOR	and a second second
S Steeren S Steeren R		anish Blancone Contractions		2 230		Amelope
		Mine An Wie Control	Store Day	2 2 2 2 2 2	\$) 00	Antelope School 208
of Mall	Sch	W Port 0 0 0 0 0 0 0 0 0 0 0 0 0 0 0 0 0 0 0	Grand Vale School No		00 00000000	School No 5 -
5. 2. 5 5 5 5 ° 6 20°	Radio Towgrolo		Creek Friday Start Land	Martin Car	The second	S C C C
		A CREW CONTRACTOR	1233 00 10 mars 2 min		Antelope	School
School No 3		ayley School No.	Grand Vale School No 3	e Contractor	Antelopey	Nor3
School No. 3	Wild Rose School No 2	+2000	TApha School No 2	The second	Richardson School No 7 - School No 3 Richardson Heart R S	Séhool No 2 15 1 2 1 1 1 1 1 1 1 1 1 1 1 1 1 1 1
	APT J Wild Rose School No 1 22		Alpha School		12	The Contraction of the contracti
Anterope 3 90 W	solution of the solution of th	chool No	IND 3 CO CO CONT			
	as senool, No 33 W P 25x7 2 53 C Defor Schoo	No.3 Con 20, Fri	AUTOTA Settled the 4	ier and a started		GR CON GR
	Star 1 Start Start a	B Lefor School No 10-5	The second second	254 2 2 2 2 2 2 2 2 2 2 2 2 2 2 2 2 2 2		Heart R School No 1
	Shiefield	Solution 2 2870 UL	Autora School No 27	Aurora School (No.)	St Stevens	2348 5 5 2 2 2 2 2 2 2 2 2 2 2 2 2 2 2 2 2
H NO 3 2 2733	St. Rits Schoel No. 2: No.2 5	Lefor School Ma		A Star of the	Chueh M 9 225	Schoold State
	27 Carto Con o Bo and a Con o	80 200 000 000 000 000 000 000 000 000 0	Aurora School No 3 J	A Contraction		No to what we have a ferral to the fere to the ferra to the ferral to the ferral to th
Stark COL	The man of the second of the	101	2759 2 21 1901	1	Stark COL	Odessa School ()
ESix School No 1	Bice Schopl Glark School No 1 Glark School No 1 	Towa school No 1	va School	WHITE Colgr	ove School	ighland School No. In School School
Start School No 3	School Nor2	~~~~~~~~~~~~~~~~~~~~~~~~~~~~~~~~~~~~~~	BUTTE	BUTTE Highland Schoe	INCZ - Seg	
WE BE Some of the second	Clark Schopi No 3		School No & Madison School No.3	I & Colgrove Saltool No 3	dightand	Highand School No.2 3 000 000 000 000 000 000 000 000 000
SV. W.S. S.	a la va la seise la	a School S	No 4	Engent-t-gos	WEL BUTTES	All a a a a a a
S S S No 4 S School - S S School - S S S S No 4	New England	STON		254	De ll lg	er School No 14
Prainty Butter	Helleckson	Helleckson Schopl No 2	CKNBUTTE Q & S & MARTIN	the start of the second		walker School No 3 [
NOT WEST RAINY BUTTE	Coon Creek	Horswill Horswill	Horswill [School No 1	Preirie Home School	1-1-++++	Walker School
			St Croix Schools	to the second	the tents	NORTH STAR
EAST BAILY, BUTTE	2600 alsonic con Havelock	Weintandy Works				BUTTE
bol No a		Sour Cligatte On FC	2533			Start Start Start
ne School No		2536 Treek	Mauzey Schop No. P.	5 5 5 5 5 5 F 253	39	Solon School No 4
Carroll School No 1	Strentow 2	Find a Co			000000	100 2421 0 100 2421
	School School September 1	ENER MARTE RAINY BD	THE O STACK	CHARLES LAKE	2	
2738	Taper Butter School No 2		School No 23	WILDLINE REPUGE	2480	a la
All and a second a		constant of the state	len School	war z z z z z z z z z z z z z z z z z z z	Racetrack 9	Burt NORTHERN PACH
Rierce Cedar Greek	ek School No 140	No. 10		6 Wyman 2495 2 24	432 00 5 10	Start Start Sugar
			and a set of the		moo and the	Watrous Skilling
	- Enterprise School	Alden	Alden		Start and	THE TOPUCASO MIL WAUKEE
Sadar Creek	Wagendort School No.2		ichool Notes and a state of the	and the series	ERE I LEHOG	E Tongo Store C
Cedar Lake Stand	CULT BOOM TO THE PORT OF THE	R 95 W	2790 A 94 W 2600	E S S S S S S S S S S S S S S S S S S S	The service of	BUTTES A758 1 BR 91 W
The start of the s	HEI INGRECOUNTY		FLATS AND ALE FLATS		At - 125	Runkel School
	1 0 1 0 0 0 0 0 0 0 0 0 0 0 0 0 0 0 0 0	65	Hettinger School -	Timber Creek School		a Sphool No 212
A WHETSTONE	Rest and a stranger	22000 2000 2000 2000 2000 2000 2000 20		Coal	All warment	Runket School Wo 3 2 2 2 2 2 2
		K-#F-2-1-7E+		CEDAR BUTTE	HETTINGER CO	1
The state of the s	Hagen Soon					ADAMS COL
Baino Butte			S 2560 S 25 50		the state	
	+ 2 g + - + - 7 - 2 + 2 7 5 - 2 ,	Stage - X	Erenzander		STAR SOUNCE BUTT	+
Casching	S S S S S S S S S S S S S S S S S S S	Bane		Autor Rate		
Cake	The state of the state	J 2 Duck Creek 1	-+-+-{~~~~~~~~~~~~~~~~~~~~~~~~~~~~~~~~~			
CHICAGO MIL WANGEd of Faith	200 20 00 200 200 200 200 200 200 200 2	2675	PEARLS BUTTE		200 - 20 - 22	
				Sold Street	no alla to	
	test a stranger and the		21 2629	BUTTE		
	Bucyfus Rucyfus	BUCKY RIDGE	a the only a solution	of the two of the		Survey Start Bar
	28397	3 ~ (4) : 3 ~ 2 270	the for the the the	MAN BUTTES	MEL SE ET OTH	annonball River
		Hettinger	A		Sup ces	2549
		Hettinger	8 11 00° * //5		Solo Direc Co	The second secon
R. 99 W. 103°00' R. 98 W. 4 MI. TO HARDING COUNTY	45	LODGEPOLE 5 MI.	R. 95 W. 30' R. 94 W. WHITE BUTTE 7 MI.	R. 93	3 W. 15'	R.92 W. 7 MI. TO U.S.
Scale 1:250,000				: \$	PRINTED BY	ARMY MAP SERVICE, CORPS OF
5 10	15 20 Statute Miles 0 25 30 Kilometers		100° LOCATION DIAGRAM FOR NL	100	His	USCS SE torical File
5 10	0 25 30 Kilometers		49°	38	Topogr	raphic Division 7
			NM 13-10 GLASGOW WOLF POINT WILLISTON MINOT	DEVILS LAKE	TOWNSHIP OR RANGE	LINE 18

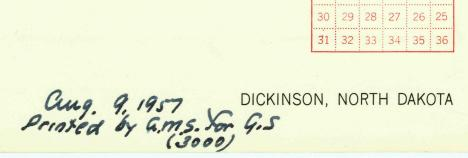
CONTOUR INTERVAL 100 FEET

TRANSVERSE MERCATOR PROJECTION

1955 MAGNETIC DECLINATION FOR THIS SHEET VARIES FROM 14°45' EASTERLY FOR THE CENTER OF THE WEST EDGE TO 13°15' EASTERLY FOR THE CENTER OF THE EAST EDGE. MEAN ANNUAL CHANGE IS 0°03' WESTERLY.

FOR SALE BY U. S. GEOLOGICAL SURVEY, DENVER 2, COLORADO OR WASHINGTON 25, D. C.

108° LOCATION DIAGRAM FOR NL 13-6 49° NM 13-10 NM 13-11 NM 13-12 NM 14-10 NM 14-11 GLASGOW WILF POINT WILLISTON MINOT DEVILS LAKE MORTANA SCIUSS NL 13-3 NL 14-11 NL 14-2 JORDAN GLENDIVE NORTH DAKOTA MONTANA NL 13-2 NL 13-3 NL 14-11 NL 14-2 MONTANA NL 13-6 NL 14-4 NL 14-5 NL 13-4 NL 13-5 DICKINSON BISMARCK NL 14-5 NL 13-6 NL 14-4 NL 14-5 NL 13-7 NL 13-8 NL 13-6 NL 14-7 ABERDEEN NL 13-7 NL 13-8 NL 13-12 NL 14-10 NL 14-11 HARDIN EKALAKA NL 13-12 NL 14-10 NL 14-11 SHERIDAN NL 13-11 NL 13-12 NL 14-10 NL 14-11 HURON



LAND GRANT BOUNDARY

TOWNSHIP OR RANGE LINE _____

