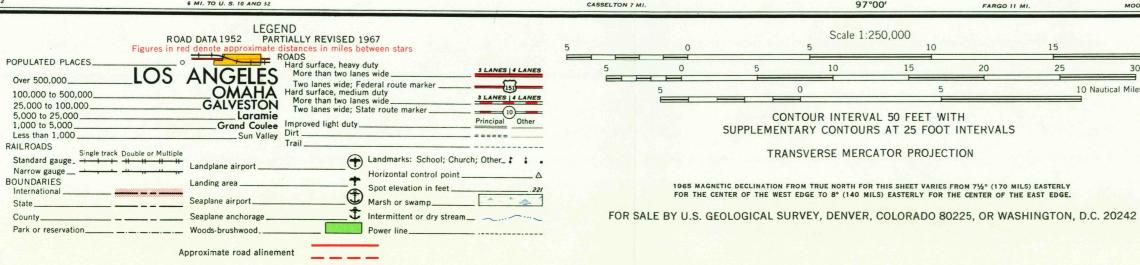
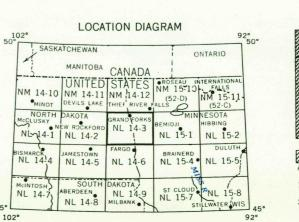



revision by U.S. Geological Survey 1967.

100,000-foot grids based on North Dakota coordinate system, north and south zones, and Minnesota coordinate system, north and central zones 10,000-meter Universal Transverse Mercator grid ticks, zone 14, shown







GRAND FORKS, N. DAK .; MINN. 1952 LIMITED REVISION 1967

U.S.C