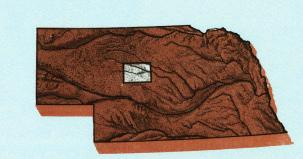


Dismal River

41100-E1-PL-100

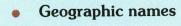
NEBRASKA




30 X 60 MINUTE QUADRANGLE

SHOWING

- Elevations in meters
- Highways, roads and other manmade structures
- Water features
- Woodland areas



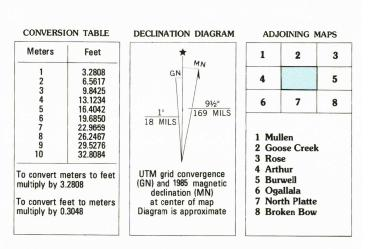


Produced by the United States Geological Survey Compiled from USGS 1:62 500-scale topographic maps dated 1948-49. Planimetry revised from aerial photographs taken 1981 and other source data. Revised information not field checked. Map edited 1985

Projection and 10 000-meter grid, zone 14, Universal Transverse Mercator 25 000-foot grid ticks based on Nebraska coordinate system, north and south zones 1927 North American Datum To place on the predicted North American Datum 1983, move the projection lines 5 meters north and 35 meters east There may be private inholdings within the boundaries of

the National or State reservations shown on this map

THIS MAP COMPLIES WITH NATIONAL MAP ACCURACY STANDARDS



FOR SALE BY U.S. GEOLOGICAL SURVEY DENVER, COLORADO 80225, OR RESTON, VIRGINIA 22092

Topographic Map Symbols

opographic map	Symbols
ary highway, hard surface	
ndary highway, hard surface	
duty road, principal street, hard or improved surface	
r road or street; trail	, executively and the same same same same
e marker: Interstate; U.S.; State	
oad: standard gage; narrow gage	. — — —
je; overpass; underpass	. + - -
el: road; railroad	
up area; locality; elevation	• 155
ort; landing field; landing strip	
onal boundary	
boundary	
ty boundary	
onal or State reservation boundary	
grant boundary	
public lands survey: range, township; section	
e, township; section line: protracted	
er transmission line; pipeline	
dam with lock	
etery; building	5-77
mill; water well; spring	
shaft; adit or cave; mine, quarry; gravel pit	
aground; picnic area; U.S. location monument	
s; cliff dwelling	[]
orted surface: strip mine, lava; sand	200000000000000000000000000000000000000
ours: index; intermediate; supplementary	, , ,
ymetric contours: index; intermediate	nomenana s eria ana ina ina ana a
am, lake: perennial; intermittent	
ds, large and small; falls, large and small	
to be submerged; marsh, swamp	
subject to controlled inundation; woodland	men man star unt san auch .
b; mangrove	, VAN ~ 0 . VAN ~ 1
ard: vinevard	

A pamphlet describing topographic maps is available on request