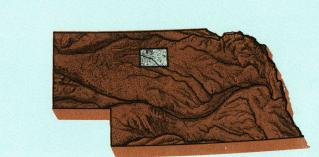


**Goose Creek NEBRASKA** 


1:100 000-scale planimetric map



421UU-A1-PL-1U(

30 X 60 MINUTE QUADRANGLE SHOWING

- Elevations in meters
- Highways, roads and other manmade structures
- Water features
- Woodland areas Geographic names



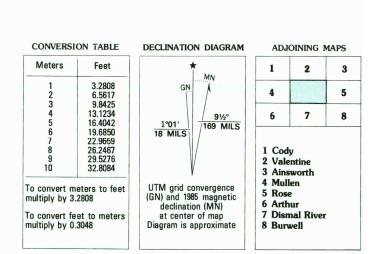
GEOLOGICAL SURVE

Produced by the United States Geological Survey Compiled from USGS 1:62 500-scale topographic maps dated 1948-1951. Planimetry revised from aerial photographs taken 1982 and other source data. Revised information not field checked. Map edited 1985 Projection and 10 000-meter grid, zone 14, Universal Transverse Mercator 25 000-foot grid ticks based on Nebraska coordinate system, north zone 1927 North American Datum To place on the predicted North American Datum 1983, move the projection lines 6 meters north and 35 meters east

NATIONAL GEODETIC VERTICAL DATUM OF 1929 ELEVATIONS SHOWN TO THE NEAREST METER

There may be private inholdings within the boundaries of the National or State reservations shown on this map

THIS MAP COMPLIES WITH NATIONAL MAP ACCURACY STANDARDS



FOR SALE BY U. S. GEOLOGICAL SURVEY, DENVER, COLORADO 8022

## Topographic Map Symbols

ropographic Map	Sylli	DOIS
Primary highway, hard surface		
Secondary highway, hard surface	-	
Light duty road, principal street, hard or improved surface	NAMES OF THE OWNER, WHEN PERSONS ASSESSED.	
Other road or street; trail		
Route marker: Interstate; U.S.; State		$\gamma$
Railroad: standard gage; narrow gage		
Bridge; overpass; underpass	<del>-     (</del>	<del> </del>  -
Tunnel: road; railroad	<del></del>	<del></del>
Built up area; locality; elevation		• '155
Airport; landing field; landing strip	-	<del>/</del>
National boundary		
State boundary		
County boundary		
National or State reservation boundary	_ ·	
Land grant boundary	-	
U.S. public lands survey: range, township; section		
Range, township; section line: protracted		
Power transmission line; pipeline		
Dam; dam with lock		<u> </u>
Cemetery; building		
Windmill; water well; spring	ž .	~
Mine shaft; adit or cave; mine, quarry; gravel pit	₽ -	× ×
Campground; picnic area; U.S. location monument	γ.	
Ruins; cliff dwelling	[]	_
Distorted surface: strip mine, lava; sand		
Contours: index; intermediate; supplementary	/	
Bathymetric contours: index; intermediate		
Stream, lake: perennial; intermittent	$\sim$	
Rapids, large and small; falls, large and small	<b>1</b>	1
Area to be submerged; marsh, swamp		The Mr.
	THE REST COME SHAPE SHAPE STREET	

A pamphlet describing topographic maps is available on request