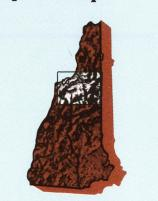
44071-A1-TM-10


Mount Washington NEW HAMPSHIRE-**VERMONT-MAINE** 1:100 000-scale metric topographic map



30 X 60 MINUTE QUADRANGLE SHOWING

- Contours and elevations in meters
- Highways, roads and other manmade structures
- Water features
- Woodland areas
- Geographic names






Produced by the United States Geological Survey Compiled from USGS 1:24 000, 1:25 000 and 1:62 500-scale topographic maps dated 1942–1982. Planimetry revised from aerial photographs taken 1978-1986 and other source data Revised information not field checked Map edited 1988

Projection and 10 000-meter grid, zone 19 Universal Transverse Mercator 25 000-foot grid ticks based on New Hampshire coordinate system, Vermont coordinate system and Maine coordinate system, west zone. 1927 North American Datum
To place on the predicted North American Datum 1983 move the projection lines 3 meters south and 39 meters west There may be private inholdings within the boundaries of the National or State reservations shown on this map

CONTOUR INTERVAL 20 METERS NATIONAL GEODETIC VERTICAL DATUM OF 1929 ELEVATIONS SHOWN TO THE NEAREST METER

THIS MAP COMPLIES WITH NATIONAL MAP ACCURACY STANDARDS



APR 2 5 1989

REC'D FILE COPY

Topographic Map Symbols

Secondary highway, hard surface	
ight duty road, principal street, hard or improved surface	***************************************
Other road or street; trail	
Route marker: Interstate; U. S.; State	
Railroad: standard gage; narrow gage	
Bridge; overpass; underpass	
Tunnel: road; railroad	
Built up area; locality; elevation	• 155
Airport; landing field; landing strip	
National boundary	
State boundary	
County boundary	
National or State reservation boundary	
and grant boundary	
J. S. public lands survey: range, township; section	
Range, township; section line: protracted	
Power transmission line; pipeline	
Dam; dam with lock	
Cemetery; building	[]
Vindmill; water well; spring	8 0 0-
Mine shaft; adıt or cave; mine, quarry; gravel pit	□ ≻ ※ ×
Campground; picnic area; U. S. location monument	* *
Ruins; cliff dwelling	L
Distorted surface: strip mine, lava; sand	
Contours: index; intermediate; supplementary	
Bathymetric contours: index; intermediate	
Stream, lake: perennial; intermittent	
Rapids, large and small; falls, large and small	
Area to be submerged; marsh, swamp	Alle Alle -
and subject to controlled inundation; woodland	the first colors paids and
Scrub: mangrove	STAN TO