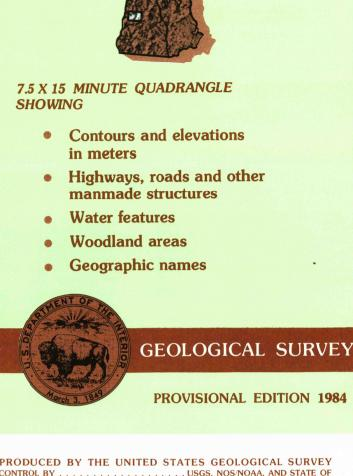


7.5 X 15 MINUTE SERIES (TOPOGRAPHIC)



New HAMPSHIRE

1:25 000-scale *metric* topographic map

PRODUCED BY THE UNITED STATES GEOLOGICAL SURVEY CONTROL BYUSGS, NOS/NOAA, AND STATE OF NEW HAMPSHIRE AGENCIES

 New HAMPSHIRE AGENCIES

 NEW HAMPSHIRE AGENCIES

 COMPILED FROM AERIAL PHOTOGRAPHS TAKEN ... 1977

 FIELD CHECKED ... 1980. MAP EDITED ... 1984

 PROJECTION ... UNIVERSAL TRANSVERSE MERCATOR

 GRID: 1000-METER UNIVERSAL TRANSVERSE MERCATOR ... ZONE 18

 10,000-FOOT STATE GRID TICKS ... NEW HAMPSHIRE

 UTM GRID DECLINATION ... 1°58' WEST

 1984 MAGNETIC NORTH DECLINATION ... 1927 NORTH AMERICAN DATUM OF 1929

 HORIZONTAL DATUM ... NATIONAL GEODETIC VERTICAL DATUM OF 1929

 HORIZONTAL DATUM ... 1927 NORTH AMERICAN DATUM

 To place on the predicted North American Datum of 1983, move

 the projection lines as shown by dashed corner ticks (4 meters south and 38 meters west)

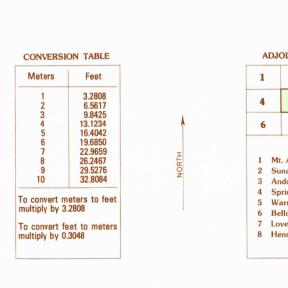
 There may be private inholdings within the boundaries of any

There may be private inholdings within the boundaries of any National or State reservations shown on this map Gray tint indicates area in which selected buildings are shown

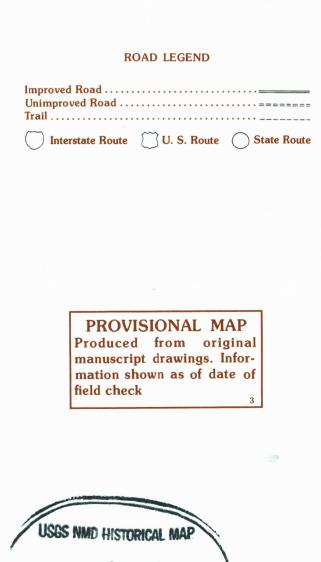
CONTOUR INTERVAL 6 METERS

CONTROL ELEVATIONS SHOWN TO THE NEAREST 0.1 METER OTHER ELEVATIONS SHOWN TO THE NEAREST METER

THIS MAP COMPLIES WITH NATIONAL MAP ACCURACY STANDARDS



FOR SALE BY U.S. GEOLOGICAL SURVEY **RESTON, VIRGINIA 22092**



MAR 2 9 1988 **REC'D FILE COP**

