


North American Datum of 1927 (NAD 27) Projection: New Jersey coordinate system (transverse Mercator) 10 000-foot ticks: New Jersey coordinate system and Pennsylvania coordinate system, south zone 1000-meter Universal Transverse Mercator grid, zone 18

North American Datum of 1983 (NAD 83) is shown by dashed corner ticks. The values of the shift between NAD 27 and NAD 83 for 7.5-minute intersections are obtainable from National Geodetic Survey NADCON software

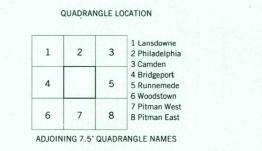
Information shown in purple may not meet USGS content standards and may conflict with previously mapped contours




222 MILS

THIS MAP COMPLIES WITH NATIONAL MAP ACCURACY STANDARDS FOR SALE BY U.S. GEOLOGICAL SURVEY, P.O. BOX 25286, DENVER, COLORADO 80225 A FOLDER DESCRIBING TOPOGRAPHIC MAPS AND SYMBOLS IS AVAILABLE ON REQUEST

FEET





1995