


1:100 000-scale metric topographic map of Tularosa **NEW MEXICO** 



30 X 60 MINUTE QUADRANGLE SHOWING

- Contours and elevations
- in meters
- Highways, roads and other manmade structures
- Water features Woodland areas
- Geographic names





Produced by the United States Geological Survey Compiled from USGS 1:24 000-scale topographic map advance materials and other source data. Map edited 1981 Projection and 10 000-meter grid, zone 13 Universal Transverse Mercator 25 000-foot grid ticks based on New Mexico coordinate system, central and west zones. 1927 North American datum To place on the predicted North American Datum 1983 move the projection lines 5 meters south and 52 meters east Certain land lines are omitted because of insufficient data There may be private inholdings within the boundaries of the National or State reservations shown on this map

CONTOUR INTERVAL 20 METERS NATIONAL GEODETIC VERTICAL DATUM OF 1929

THIS MAP COMPLIES WITH NATIONAL MAP ACCURACY STANDARDS

FOR SALE BY U.S. GEOLOGICAL SURVEY, P.O. BOX 25286, DENVER, COLORADO, 80225





Other road or street; trail ....

A pamphlet describing topographic maps is available on request