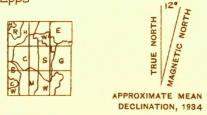




Topography by Max.J. Gleissner, T.T.Ranney, W.S. Higginson, M.C. McClellan, C.E. Walker, R.G.Carpenter, John Stricklin and Nute Epps Control by U.S. Geological Survey Surveyed in 1934





Contour interval 20 feet

Datum is mean sea level



4 Miles

