

Tonopah NEVADA


1:100 000-scale *metric* topographic map



38117-A1-TM-100

30 X 60 MINUTE QUADRANGLE SHOWING

- Contours and elevations in meters
- Highways, roads and other
- manmade structures
- Water features
- Woodland areas
- Geographic names



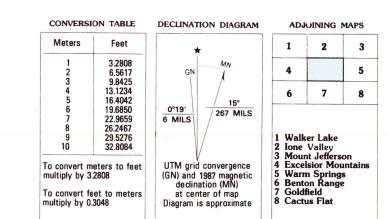
Compiled from USGS 1:24 000 and 1:62 500-scale topographic maps dated 1961–1982. Planimetry revised from aerial photographs taken 1980 and other source data Revised information not field checked Map edited 1987 Projection and 10 000-meter grid, zone 11 Universal Transverse Mercator 25 000-foot grid ticks based on Nevada coordinate system, central and west zones. 1927 North American Datum
To place on the predicted North American Datum 1983 move
the projection lines 11 meters north and 81 meters east

Produced by the United States Geological Survey


CONTOUR INTERVAL 50 METERS SUPPLEMENTARY CONTOUR INTERVAL 10 METERS NATIONAL GEODETIC VERTICAL DATUM OF 1929

There may be private inholdings within the boundaries of the National or State reservations shown on this map

ELEVATIONS SHOWN TO THE NEAREST METER THIS MAP COMPLIES WITH NATIONAL MAP ACCURACY STANDARDS



USGS NMD HISTORICAL MAP OR RESTON, VIRGINIA 22092 MAR 2 9 1988



A pamphlet describing topographic maps is available on request

