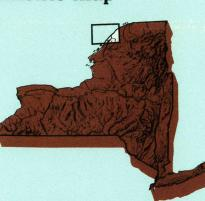
## Ogdensburg NEW YORK

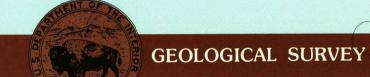
44075-E1-PL-100

1:100 000-scale planimetric map



30 X 60 MINUTE QUADRANGLE SHOWING

- Elevations in meters
- Highways, roads and other manmade structures
- Water features
- Woodland areas Geographic names



Produced by the United States Geological Survey Compiled from USGS 1:24 000-scale topographic maps dated 1963-1982. Planimetry revised from aerial photographs

taken 1980 and other source data. Revised information not


field checked. Map edited 1985 Projection and 10 000-meter grid, zone 18, Universal Transverse Mercator

25 000-foot grid ticks based on New York coordinate system, east zone 1927 North American Datum

To place on the predicted North American Datum 1983, move the projection lines 2 meters south and 28 meters west There may be private inholdings within the boundaries of the National or State reservations shown on this map

NATIONAL GEODETIC VERTICAL DATUM OF 1929 ELEVATIONS SHOWN TO THE NEAREST METER

THIS MAP COMPLIES WITH NATIONAL MAP ACCURACY STANDARDS



USGS NMD HISTORICAL HOMP SALE BY U.S. GEOLOGICAL SURVEY APR 1 6 1986

Topographic Map Symbols

Light duty road, principal street, hard or improved surface .... Other road or street; trail...... Route marker: Interstate; U.S.; State ..... Railroad: standard gage; narrow gage...... Bridge; overpass; underpass..... Tunnel: road; railroad...... Built up area; locality; elevation .... <del>/</del> / \_ . \_\_\_\_\_\_ National or State reservation boundary.... Land grant boundary..... Cemetery; building...... Windmill; water well; spring..... Mine shaft; adit or cave; mine, quarry; gravel pit...... Ruins; cliff dwelling...... Distorted surface: strip mine, lava; sand ...... Stream, lake: perennial; intermittent...... Rapids, large and small; falls, large and small..... Area to be submerged; marsh, swamp.....

A pamphlet describing topographic maps is available on request