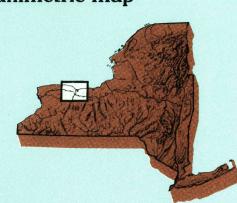


Rochester

NEW YORK


1:100 000-scale planimetric map



30 X 60 MINUTE QUADRANGLE SHOWING

- Elevations in meters
- Highways, roads and other
- manmade structures
- Water features
- Woodland areasGeographic names





Produced by the United States Geological Survey

Compiled from USGS 1:24 000-scale topographic maps dated 1952–1978. Planimetry revised from aerial photographs taken 1981 and other source data. Revised information not field checked. Map edited 1984

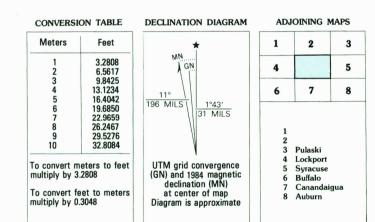
Projection and 10 000-meter grid, zone 18: Universal Transverse Mercator. 25 000-foot grid ticks based on New York coordinate system, west and central zones. 1927 North American Datum To place on the predicted North American Datum 1983 move the projection lines 2 meters south and 23 meters west

There may be private inholdings within the boundaries of the National or State reservations shown on this map

NATIONAL GEODETIC VERTICAL DATUM OF 1929


ELEVATIONS SHOWN TO THE NEAREST METER

THIS MAP COMPLIES WITH NATIONAL MAP ACCURACY STANDARDS



FOR SALE BY U. S. GEOLOGICAL SURVEY RESTON, VIRGINIA 22092

## Topographic Map Symbols



A pamphlet describing topographic maps is available on request

RETURN TO:
USGS NMD HISTORICAL MAP ARCHIVES