



4474-144-T25






Produced by the United States Geological Survey Compiled by photogrammetric methods from aerial photographs taken 1976. Field checked 1976

To place on the predicted North American datum 1983

This area also covered by 1:25 000-scale orthophotoquad

CONTROL ELEVATIONS SHOWN TO THE NEAREST 0.1 METER

THIS MAP COMPLIES WITH NATIONAL MAP ACCURACY STANDARDS FOR SALE BY U.S. GEOLOGICAL SURVEY



Topographic Map Symbols

. — — — — — — — . _ _ _ _ _

A pamphlet describing topographic maps is available on request

