
43073-H7-TM-025


Blue Ridge NEW YORK

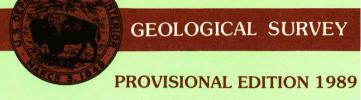
1:25 000-scale metric topographic map



7.5 X 15 MINUTE QUADRANGLE SHOWING

- Contours and elevations in meters
- Highways, roads and other manmade structures
- Water features
- Water reaturesWoodland areas
- Geographic names

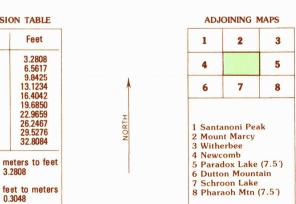




CONTOUR INTERVAL 6 METERS

CONTROL AND FIELD ESTABLISHED ELEVATIONS SHOWN TO THE NEAREST 0.1 METER. OTHER ELEVATIONS SHOWN TO THE NEAREST METER

THIS MAP COMPLIES WITH NATIONAL MAP ACCURACY STANDARDS



FOR SALE BY U. S. GEOLOGICAL SURVEY
DENVER, COLORADO 80225, OR RESTON, VIRGINIA 22092

ROAD LEGEND

Unimproved Road
Trail

Interstate Route

U. S. Route

State Route

PROVISIONAL MAP
Produced from original
manuscript drawings. Information shown as of date of
photography.

1

