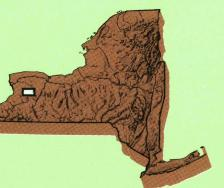


Corfu **NEW YORK**

1:25 000-scale metric topographic map




42078-H3-TM-02

7.5 X 15 MINUTE QUADRANGLE SHOWING

- Contours and elevations
- in meters Highways, roads and other manmade structures

- Water features
- Woodland areas
- Geographic names

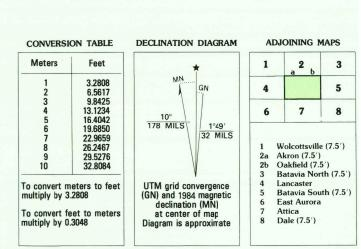


Produced by the United States Geological Survey in cooperation with New York Department of Transportation Control by USGS, NOS/NOAA, and USCE Compiled by photogrammetric methods from aerial photographs taken 1974 and 1980. Field checked 1974 and 1980. West half revised from aerial photographs taken 1981. Map edited 1984 Supersedes Corfu and Alexander 1:24,000-scale maps dated 1949

Projection and 1000-meter grid, zone 17: Universal Transverse Mercator 10,000-foot grid ticks based on New York coordinate system, west zone
1927 North American Datum
To place on the predicted North American Datum,1983
move the projection lines 2 meters south and
21 meters west as shown by dashed corner ticks There may be private inholdings within the boundaries of the National or State reservations shown on this map

CONTOUR INTERVAL 2 METERS NATIONAL GEODETIC VERTICAL DATUM OF 1929 CONTROL ELEVATIONS SHOWN TO THE NEAREST 0.1 METER OTHER ELEVATIONS SHOWN TO THE NEAREST 0.5 METER

THIS MAP COMPLIES WITH NATIONAL MAP ACCURACY STANDARDS



FOR SALE BY U. S. GEOLOGICAL SURVEY RESTON, VIRGINIA 22092

Topographic Map Symbols

Primary highway, hard surface Secondary highway, hard surface . Light-duty road, hard or improved surface . Unimproved road; trail . . . Route marker: Interstate; U. S.; State . Railroad: standard gage; narrow gage . Bridge; drawbridge ... Footbridge; overpass; underpass . . Built-up area: only selected landmark buildings shown House; barn; church; school; large structure .

Civil township, precinct, district . Incorporated city, village, town . . Land grant with monument; found section corner

U. S. public lands survey: range, township; section .

Range, township; section line: location approximat Fence or field line . Power transmission line, located tower

Campground; picnic area; U. S. location monument Windmill; water well; spring . . Mine shaft; prospect; adit or cave . Contours: index; intermediate; supplementary; depression

Distorted surface: strip mine, lava; sand ...

Scrub; mangrove . Orchard; vineyard . .

Perennial lake and stream; intermittent lake and stream . Rapids, large and small; falls, large and small ... Submerged marsh; marsh, swamp . Land subject to controlled inundation; woodland .

RETURN TO: USGS NMD HISTORICAL MAP ARCHIVES

A pamphlet describing topographic maps is available on request