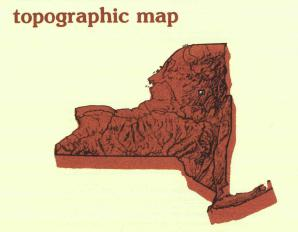




## Indian Lake NEW YORK

1:25 000-scale metric

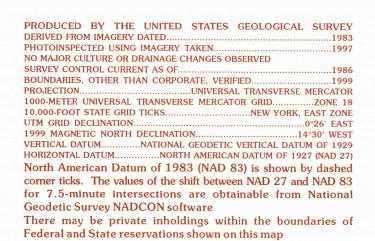


7.5 X 15 MINUTE QUADRANGLE SHOWING

- Contours and elevations
- in meters
- Highways, roads and other manmade structures
- Water features
- Woodland areas
- Geographic names

U.S. Department of the Interior U.S. Geological Survey


PROVISIONAL EDITION 1997



CONTOUR INTERVAL 6 METERS

CONTROL AND FIELD ESTABLISHED ELEVATIONS
SHOWN TO THE NEAREST 0.1 METER
OTHER ELEVATIONS SHOWN TO THE NEAREST METER

THIS MAP COMPLIES WITH NATIONAL MAP ACCURACY STANDARDS



ISBN 0-607-92060-2 9 780607 920604

ROAD LEGEND

RECEIVED

USGS NMD HISTORICAL MAP ARCHIVES

SEP 3 0 1999

PROVISIONAL MA

Produced from original manuscript drawings. Information shown as of date of photography.

FOR SALE BY U.S. GEOLOGICAL SURVEY P.O. BOX 25286, DENVER, COLORADO 80225



