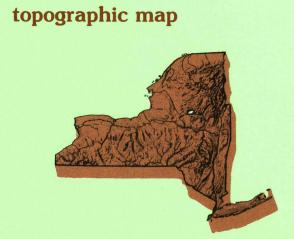


Piseco Lake

43074-D5-TM-025


**NEW YORK** 

1:25 000-scale metric



7.5 X 15 MINUTE QUADRANGLE

- SHOWING Contours and elevations
  - in meters
- Highways, roads and other manmade structures
- Water features
- Woodland areas
- Geographic names



PRODUCED BY THE UNITED STATES GEOLOGICAL SURVEY To place on the predicted North American Datum of 1983, move the projection lines as shown by dashed corner ticks (3 meters south and 32 meters west) There may be private inholdings within the boundaries of any Federal or State reservations shown on this map


No distinction made between houses, barns, and other buildings

CONTOUR INTERVAL 6 METERS

CONTROL AND FIELD ESTABLISHED ELEVATIONS SHOWN TO THE NEAREST 0.1 METER OTHER ELEVATIONS SHOWN TO THE NEAREST METER

THIS MAP COMPLIES WITH NATIONAL MAP ACCURACY STANDARDS

## FOR SALE BY U.S. GEOLOGICAL SURVEY



To convert feet to meters multiply by 0.3048



ROAD LEGEND

Interstate Route U. S. Route State Route

PROVISIONAL MAP
Produced from original
manuscript drawings. Information shown as of date of



photography.