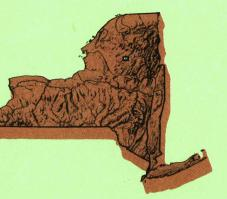

43074-G5-TM-025 Raquette Lake NEW YORK




- Water features



CONTROL AND FIELD ESTABLISHED ELEVATIONS SHOWN TO THE NEAREST 0.1 METER. OTHER ELEVATIONS SHOWN TO THE NEAREST METER

THIS MAP COMPLIES WITH NATIONAL MAP ACCURACY STANDARDS



FOR SALE BY U. S. GEOLOGICAL SURVEY DENVER, COLORADO 80225, OR RESTON, VIRGINIA 22092

ROAD LEGEND

Interstate Route U. S. Route State Route

PROVISIONAL MAP
Produced from original
manuscript drawings. Information shown as of date of

