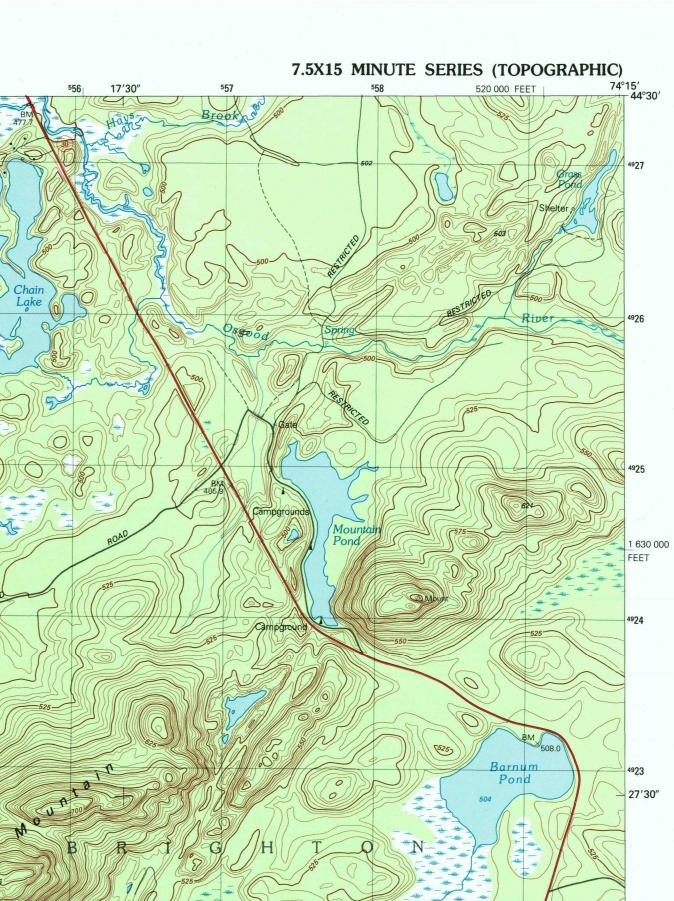
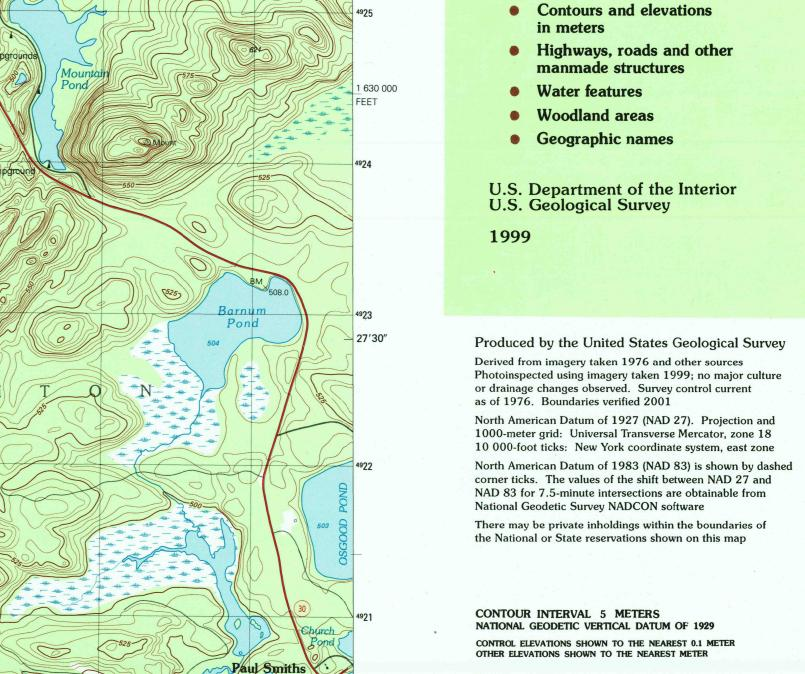


INTERIOR-GEOLOGICAL SURVEY, RESTON, VIRGINIA-2001

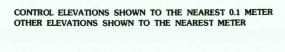


Spitfire Lal

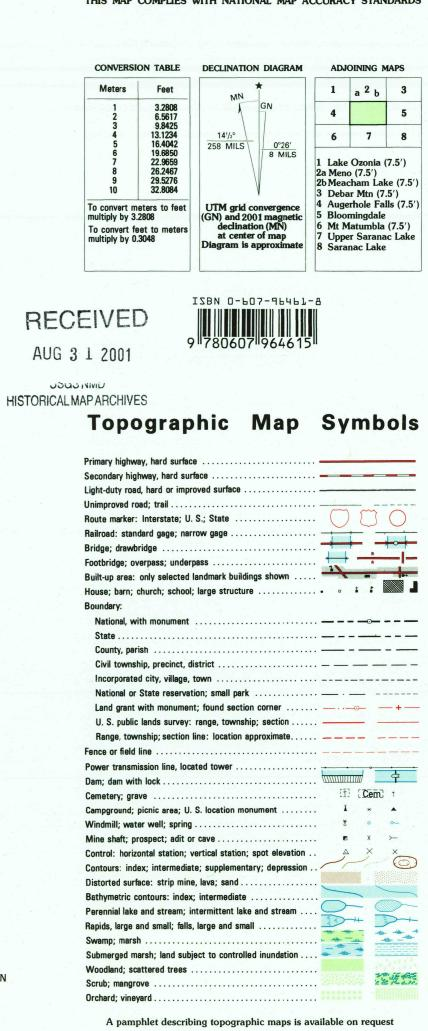


LOWER

SAINT REGIS LAKE



THIS MAP COMPLIES WITH NATIONAL MAP ACCURACY STANDARDS





P.O. BOX 25286, DENVER, COLORADO 80225

SAINT REGIS MTN., NEW YORK 1999

¹ 44°22′30″

74°1

B Street Saint Regis



EXAMPLE SCIENCE for a changing world

Saint Regis Mtn. NEW YORK

1:25 000-scale metric topographic map of

7.5 X 15 MINUTE QUADRANGLE

in meters

SHOWING