INTERIOR—GEOLOGICAL SURVEY, RESTON, VIRGINIA— 1979

SCALE 1:25 000

1 CENTIMETER ON THE MAP REPRESENTS 250 METERS ON THE GROUND

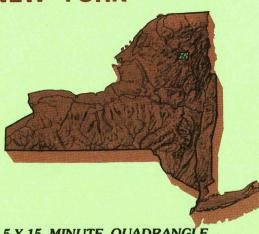
CONTOUR INTERVAL 10 METERS

1 CONTOUR INTERVAL 10 METERS

4474-111-T25

1:25 000-scale metric topographic map of


Santanoni Peak



7.5 X 15 MINUTE QUADRANGLE

- Contours and elevations
- Highways, roads and other manmade structures

- Water features
- Woodland areas
- Geographic names



1979


Produced by the United States Geological Survey Control by USGS and NOS/NOAA Compiled by photogrammetric methods from aerial photographs taken 1976. Field checked 1976

Map edited 1979

Projection and 1000-meter grid, zone 18: Universal **Transverse Mercator** 10,000-foot grid ticks based on New York coordinate system, east zone. 1927 North American datum To place on the predicted North American datum 1983 move the projection lines 2 meters south and 32 meters west as shown by dashed corner ticks There may be private inholdings within the boundary of the State reservation shown on this map

CONTOUR INTERVAL 10 METERS NATIONAL GEODETIC VERTICAL DATUM OF 1929 CONTROL ELEVATIONS SHOWN TO THE NEAREST 0.1 METER OTHER ELEVATIONS SHOWN TO THE NEAREST METER

THIS MAP COMPLIES WITH NATIONAL MAP ACCURACY STANDARDS



FOR SALE BY U. S. GEOLOGICAL SURVEY RESTON, VIRGINIA 22092

Topographic Map Symbols

Secondary highway, hard surface . Light-duty road, hard or improved surface Unimproved road; trail . . . Route marker: Interstate; U. S.; State . Railroad: standard gage; narrow gage . . Footbridge; overpass; underpass . . Built-up area: only selected landmark buildings shown . . House; barn; church; school; large structure ...

National, with monument County, parish ... Incorporated city, village, town ... National or State reservation; small park U. S. public lands survey: range, township; section .

Power transmission line, located tower . Dam; dam with lock . . Campground; picnic area; U. S. location monument Windmill; water well; spring . . Mine shaft; prospect; adit or cave . . Control: horizontal station; vertical station; spot elevation .

Contours: index; intermediate; supplementary; depression . . Distorted surface: strip mine, lava; sand . . Bathymetric contours: index; intermediate .

SANTANONI PEAK, NEW YORK
RETURN TO: 4474-111-T25

RETURN TO: 4
USGS NMD HISTORICAL MAP ARCHIVES

Perennial lake and stream; intermittent lake and stream . . Rapids, large and small; falls, large and small ... Swamp; marsh ...

Submerged (narsh; land subject to controlled inundation . . . Woodland; scattered trees . Scrub; mangrove . Orchard; vineyard . .

A pamphlet describing topographic maps is available on request

