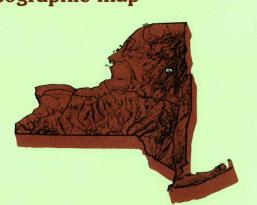




Thirteenth Lake NEW YORK

1:25 000-scale metric topographic map

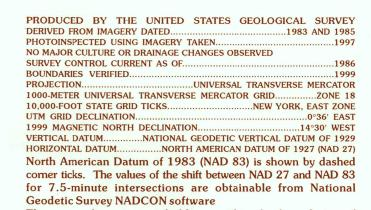


7.5 X 15 MINUTE QUADRANGLE SHOWING

- Contours and elevations
- in meters
- Highways, roads and other manmade structures
- Water features Woodland areas
- Geographic names

U.S. Department of the Interior U.S. Geological Survey

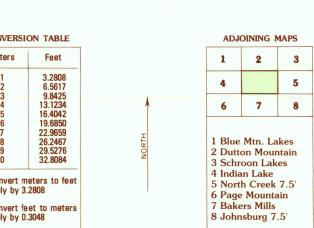
PROVISIONAL EDITION 1997



There may be private inholdings within the boundaries of Federal and State reservations shown on this map CONTOUR INTERVAL 6 METERS
NATIONAL GEODETIC VERTICAL DATUM OF 1929

CONTROL AND FIELD ESTABLISHED ELEVATIONS SHOWN TO THE NEAREST 0.1 METER OTHER ELEVATIONS SHOWN TO THE NEAREST METER

THIS MAP COMPLIES WITH NATIONAL MAP ACCURACY STANDARDS



ISBN 0-607-92058-0 9 780607 920581

ROAD LEGEND

Interstate Route U. S. Route State Route

RECEIVED

SEP 3 0 1999

USGS NMD HISTORICAL MAP ARCHIVES

PROVISIONAL MAP Produced from original manuscript drawings. Information shown as of date of

FOR SALE BY U.S. GEOLOGICAL SURVEY
P.O. BOX 25286, DENVER, COLORADO 80225



